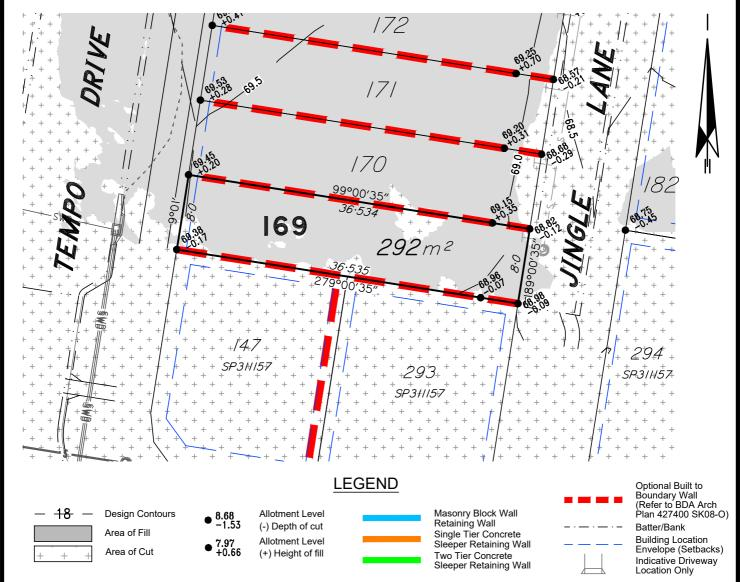
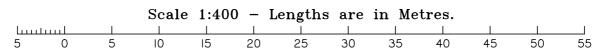
AVJennings[®]





- ALLOTMENTS MAY HAVE BEEN TRIMMED, RESHAPED AND TOPSOIL RESPREAD. ANY EARTHWORKS OR FILL ASSOCIATED WITH THOSE WORKS IS NOT SHOWN AND HAS NOT BEEN SUBJECT TO ENGINEERING COMPACTION REQUIREMENTS. IT IS ANTICIPATED THE DEPTH OF SUCH WORKS WOULD NOT EXCEED 450mm, HOWEVER, ISOLATED AREAS GREATER THAN THAT DEPTH MAY OCCUR.
- IT IS THE PURCHASER'S RESPONSIBILITY TO ARRANGE THEIR OWN INDEPENDENT GEOTECHNICAL TESTING ON A FILLED OR ANY ALLOTMENT TO DETERMINE FOUNDATION REQUIREMENTS PRIOR TO CONSTRUCTION.
- IT IS THE PURCHASER'S RESPONSIBILITY TO OBTAIN THE ACCURATE LOCATION OF SERVICES FROM THE LOCAL AUTHORITY.
- THE DIMENSIONS AND AREAS SHOWN ON THIS PLAN ARE SUBJECT TO FINAL COUNCIL SEALING APPROVAL AND REGISTRATION IN THE DEPARTMENT OF RESOURCES.
- EARTHWORKS FILL ON THE SUBJECT ALLOTMENT WILL BE UNDERTAKEN AND COMPACTED IN ACCORDANCE WITH THE PROVISIONS OF AS3798-2007 TABLES 5.1 AND 8.1 UNDER
- ALL CIVIL SERVICES SHOWN ARE FOR INFORMATION PURPOSES ONLY AND ARE NOT REQUIRED UNDER THE PROVISIONS OF THE LAND SALES ACT. THE LOCATION OF SERVICES IS SUBJECT TO CHANGE WITHOUT NOTICE. IT IS THE PURCHASER'S RESPONSIBILITY TO CONFIRM THE LOCATION OF THE SERVICES BY FIELD SURVEY.
- FUTURE LOTS ARE INDICATIVE ONLY AND ARE SUBJECT TO CHANGE AT THE DEVELOPER'S ABSOLUTE DISCRETION.



The dimensions and areas shown hereon are subject to field survey and also to the requirements of Council and any other authority which may have requirements under any relevant legislation.

Contour Interval 0.5 Metres.

See draft plan SP327444 for more information.

Refer to City of Ipswich Minor Alteration to Development Approval 2834/2019/MAPDA/B dated 3 August 2022 for full details.

Operation Works Approval TBD.

This note is an integral part of this plan.

DISCLOSURE PLAN

Description

PROPOSED LOT 169 CADENCE RIPLEY LAND AT BINNIES ROAD **RIPLEY**

1:400 at A4

LOT 905 ON SP327443 Scale in Metres

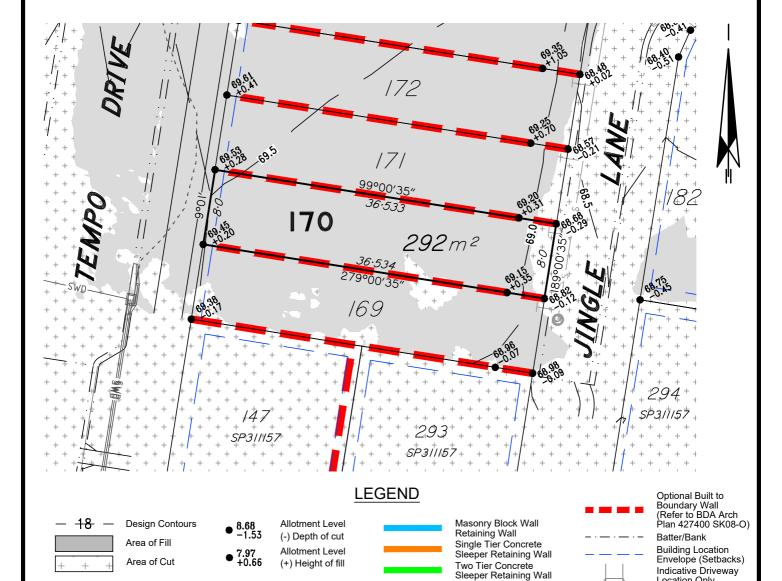
Norris Clarke & O'Brien Pty Ltd Licensed Surveyors Town Planners **Development Consultants**

Level 1 - Aldi Centre, 12 Bishop Street
Kelvin Grove QLD 4059
ph: 07 3012 0000 fax: 07 3012 0099
email: info@ncob.com.au
ACN 056 870 770 ABN 15 056 870 770

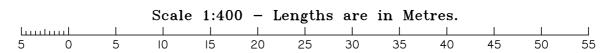
Digital File 10935DP—4A.DWG

AVJennings[®]





- ALLOTMENTS MAY HAVE BEEN TRIMMED, RESHAPED AND TOPSOIL RESPREAD. ANY EARTHWORKS OR FILL ASSOCIATED WITH THOSE WORKS IS NOT SHOWN AND HAS NOT BEEN SUBJECT TO ENGINEERING COMPACTION REQUIREMENTS. IT IS ANTICIPATED THE DEPTH OF SUCH WORKS WOULD NOT EXCEED 450mm, HOWEVER, ISOLATED AREAS GREATER THAN THAT DEPTH MAY OCCUR.
- IT IS THE PURCHASER'S RESPONSIBILITY TO ARRANGE THEIR OWN INDEPENDENT GEOTECHNICAL TESTING ON A FILLED OR ANY ALLOTMENT TO DETERMINE FOUNDATION REQUIREMENTS PRIOR TO CONSTRUCTION.
- IT IS THE PURCHASER'S RESPONSIBILITY TO OBTAIN THE ACCURATE LOCATION OF SERVICES FROM THE LOCAL AUTHORITY.
- THE DIMENSIONS AND AREAS SHOWN ON THIS PLAN ARE SUBJECT TO FINAL COUNCIL SEALING APPROVAL AND REGISTRATION IN THE DEPARTMENT OF RESOURCES.
- EARTHWORKS FILL ON THE SUBJECT ALLOTMENT WILL BE UNDERTAKEN AND COMPACTED IN ACCORDANCE WITH THE PROVISIONS OF AS3798-2007 TABLES 5.1 AND 8.1 UNDER
- ALL CIVIL SERVICES SHOWN ARE FOR INFORMATION PURPOSES ONLY AND ARE NOT REQUIRED UNDER THE PROVISIONS OF THE LAND SALES ACT. THE LOCATION OF SERVICES IS SUBJECT TO CHANGE WITHOUT NOTICE. IT IS THE PURCHASER'S RESPONSIBILITY TO CONFIRM THE LOCATION OF THE SERVICES BY FIELD SURVEY.
- FUTURE LOTS ARE INDICATIVE ONLY AND ARE SUBJECT TO CHANGE AT THE DEVELOPER'S ABSOLUTE DISCRETION.



The dimensions and areas shown hereon are subject to field survey and also to the requirements of Council and any other authority which may have requirements under any relevant legislation.

Contour Interval 0.5 Metres.

See draft plan SP327444 for more information.

Refer to City of Ipswich Minor Alteration to Development Approval 2834/2019/MAPDA/B dated 3 August 2022 for full details.

Operation Works Approval TBD.

This note is an integral part of this plan.

DISCLOSURE PLAN

Description

PROPOSED LOT 170 CADENCE RIPLEY LAND AT BINNIES ROAD **RIPLEY** LOT 905 ON SP327443

Scale in Metres 1:400 at A4

Norris Clarke & O'Brien Pty Ltd Licensed Surveyors Town Planners **Development Consultants**

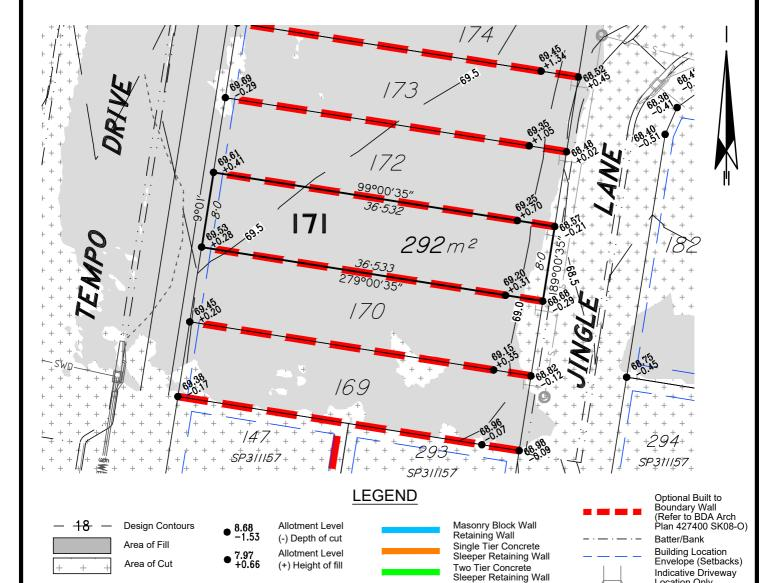
Location Only

Level 1 - Aldi Centre, 12 Bishop Street
Kelvin Grove QLD 4059
ph: 07 3012 0000 fax: 07 3012 0099
email: info@ncob.com.au
ACN 056 870 770 ABN 15 056 870 770


Digital File 10935DP—4A.DWG

AVJennings[®]





- ALLOTMENTS MAY HAVE BEEN TRIMMED, RESHAPED AND TOPSOIL RESPREAD. ANY EARTHWORKS OR FILL ASSOCIATED WITH THOSE WORKS IS NOT SHOWN AND HAS NOT BEEN SUBJECT TO ENGINEERING COMPACTION REQUIREMENTS. IT IS ANTICIPATED THE DEPTH OF SUCH WORKS WOULD NOT EXCEED 450mm, HOWEVER, ISOLATED AREAS GREATER THAN THAT DEPTH MAY OCCUR.
- IT IS THE PURCHASER'S RESPONSIBILITY TO ARRANGE THEIR OWN INDEPENDENT GEOTECHNICAL TESTING ON A FILLED OR ANY ALLOTMENT TO DETERMINE FOUNDATION REQUIREMENTS PRIOR TO CONSTRUCTION.
- IT IS THE PURCHASER'S RESPONSIBILITY TO OBTAIN THE ACCURATE LOCATION OF SERVICES FROM THE LOCAL AUTHORITY.
- THE DIMENSIONS AND AREAS SHOWN ON THIS PLAN ARE SUBJECT TO FINAL COUNCIL SEALING APPROVAL AND REGISTRATION IN THE DEPARTMENT OF RESOURCES.
- EARTHWORKS FILL ON THE SUBJECT ALLOTMENT WILL BE UNDERTAKEN AND COMPACTED IN ACCORDANCE WITH THE PROVISIONS OF AS3798-2007 TABLES 5.1 AND 8.1 UNDER
- ALL CIVIL SERVICES SHOWN ARE FOR INFORMATION PURPOSES ONLY AND ARE NOT REQUIRED UNDER THE PROVISIONS OF THE LAND SALES ACT. THE LOCATION OF SERVICES IS SUBJECT TO CHANGE WITHOUT NOTICE. IT IS THE PURCHASER'S RESPONSIBILITY TO CONFIRM THE LOCATION OF THE SERVICES BY FIELD SURVEY.
- FUTURE LOTS ARE INDICATIVE ONLY AND ARE SUBJECT TO CHANGE AT THE DEVELOPER'S ABSOLUTE DISCRETION.



The dimensions and areas shown hereon are subject to field survey and also to the requirements of Council and any other authority which may have requirements under any relevant legislation.

Contour Interval 0.5 Metres.

See draft plan SP327444 for more information.

Refer to City of Ipswich Minor Alteration to Development Approval 2834/2019/MAPDA/B dated 3 August 2022 for full details.

Operation Works Approval TBD.

This note is an integral part of this plan.

DISCLOSURE PLAN

Description

PROPOSED LOT 171 CADENCE RIPLEY LAND AT BINNIES ROAD **RIPLEY**

1:400 at A4

LOT 905 ON SP327443 Scale in Metres

Norris Clarke & O'Brien Pty Ltd Licensed Surveyors Town Planners Development Consultants

Location Only

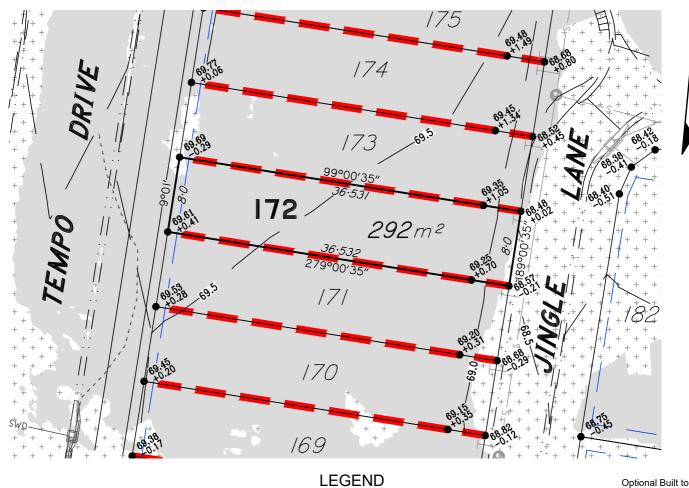
Level 1 - Aldi Centre, 12 Bishop Street Level 1 - Aid Centre, 12 Bisnop Street
Kelvin Grove QLD 4059
ph: 07 3012 0000 fax: 07 3012 0099
email: info@ncob.com.au
ACN 056 870 770 ABN 15 056 870 770

Digital File 10935DP—4A.DWG

Ref. 10935DP-171

AVJennings[®]





18 Design Contours

Area of Fill

Area of Cut

Allotment Level (-) Depth of cut Allotment Level


(+) Height of fill

Masonry Block Wall Retaining Wall Single Tier Concrete Sleeper Retaining Wall Two Tier Concrete Sleeper Retaining Wall

Boundary Wall (Refer to BDA Arch Plan 427400 SK08-O) Batter/Bank **Building Location**

Envelope (Setbacks) Indicative Driveway Location Only

- ALLOTMENTS MAY HAVE BEEN TRIMMED, RESHAPED AND TOPSOIL RESPREAD. ANY EARTHWORKS OR FILL ASSOCIATED WITH THOSE WORKS IS NOT SHOWN AND HAS NOT BEEN SUBJECT TO ENGINEERING COMPACTION REQUIREMENTS. IT IS ANTICIPATED THE DEPTH OF SUCH WORKS WOULD NOT EXCEED 450mm, HOWEVER, ISOLATED AREAS GREATER THAN THAT DEPTH MAY OCCUR.
- IT IS THE PURCHASER'S RESPONSIBILITY TO ARRANGE THEIR OWN INDEPENDENT GEOTECHNICAL TESTING ON A FILLED OR ANY ALLOTMENT TO DETERMINE FOUNDATION REQUIREMENTS PRIOR TO CONSTRUCTION.
- IT IS THE PURCHASER'S RESPONSIBILITY TO OBTAIN THE ACCURATE LOCATION OF SERVICES FROM THE LOCAL AUTHORITY.
- THE DIMENSIONS AND AREAS SHOWN ON THIS PLAN ARE SUBJECT TO FINAL COUNCIL SEALING APPROVAL AND REGISTRATION IN THE DEPARTMENT OF RESOURCES.
- EARTHWORKS FILL ON THE SUBJECT ALLOTMENT WILL BE UNDERTAKEN AND COMPACTED IN ACCORDANCE WITH THE PROVISIONS OF AS3798-2007 TABLES 5.1 AND 8.1 UNDER
- ALL CIVIL SERVICES SHOWN ARE FOR INFORMATION PURPOSES ONLY AND ARE NOT REQUIRED UNDER THE PROVISIONS OF THE LAND SALES ACT. THE LOCATION OF SERVICES IS SUBJECT TO CHANGE WITHOUT NOTICE. IT IS THE PURCHASER'S RESPONSIBILITY TO CONFIRM THE LOCATION OF THE SERVICES BY FIELD SURVEY.
- FUTURE LOTS ARE INDICATIVE ONLY AND ARE SUBJECT TO CHANGE AT THE DEVELOPER'S ABSOLUTE DISCRETION.



The dimensions and areas shown hereon are subject to field survey and also to the requirements of Council and any other authority which may have requirements under any relevant legislation.

Contour Interval 0.5 Metres.

See draft plan SP327444 for more information.

Refer to City of Ipswich Minor Alteration to Development Approval 2834/2019/MAPDA/B dated 3 August 2022 for full details.

Operation Works Approval TBD.

This note is an integral part of this plan.

DISCLOSURE PLAN

Description

PROPOSED LOT 172 CADENCE RIPLEY LAND AT BINNIES ROAD RIPLEY LOT 905 ON SP327443

Scale in Metres 1:400 at A4

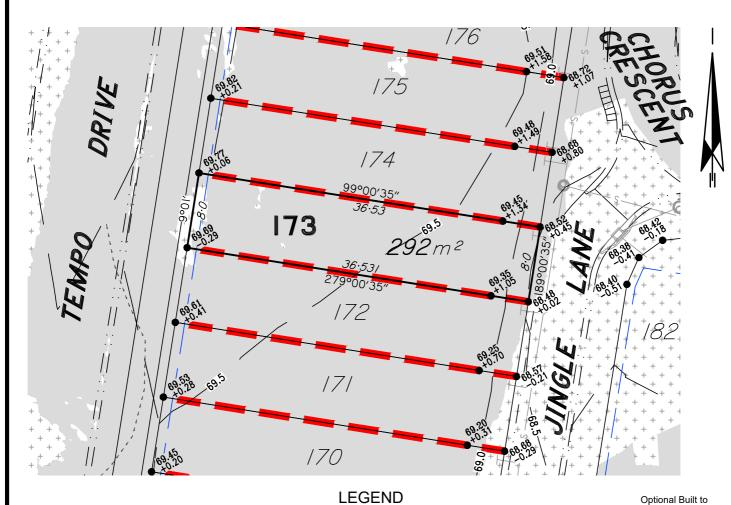
Norris Clarke & O'Brien Pty Ltd Licensed Surveyors Town Planners Development Consultants

Level 1 - Aldi Centre, 12 Bishop Street Level 1 - Aidl centre, 12 Bisnop Street Kelvin Grove QLD 4059 ph: 07 3012 0000 fax: 07 3012 0099 email: info@ncob.com.au ACN 056 870 770 ABN 15 056 870 770

Digital File 10935DP—4A.DWG

AVJennings[®]





18 Area of Cut

Design Contours Area of Fill

Allotment Level (-) Depth of cut Allotment Level (+) Height of fill

Masonry Block Wall Retaining Wall Single Tier Concrete Sleeper Retaining Wall Two Tier Concrete Sleeper Retaining Wall

Boundary Wall (Refer to BDA Arch Plan 427400 SK08-O) Batter/Bank **Building Location** Envelope (Setbacks) Indicative Driveway

Location Only

- ALLOTMENTS MAY HAVE BEEN TRIMMED, RESHAPED AND TOPSOIL RESPREAD. ANY EARTHWORKS OR FILL ASSOCIATED WITH THOSE WORKS IS NOT SHOWN AND HAS NOT BEEN SUBJECT TO ENGINEERING COMPACTION REQUIREMENTS. IT IS ANTICIPATED THE DEPTH OF SUCH WORKS WOULD NOT EXCEED 450mm, HOWEVER, ISOLATED AREAS GREATER THAN THAT DEPTH MAY OCCUR.
- IT IS THE PURCHASER'S RESPONSIBILITY TO ARRANGE THEIR OWN INDEPENDENT GEOTECHNICAL TESTING ON A FILLED OR ANY ALLOTMENT TO DETERMINE FOUNDATION REQUIREMENTS PRIOR TO CONSTRUCTION.
- IT IS THE PURCHASER'S RESPONSIBILITY TO OBTAIN THE ACCURATE LOCATION OF SERVICES FROM THE LOCAL AUTHORITY.
- THE DIMENSIONS AND AREAS SHOWN ON THIS PLAN ARE SUBJECT TO FINAL COUNCIL SEALING APPROVAL AND REGISTRATION IN THE DEPARTMENT OF RESOURCES.
- EARTHWORKS FILL ON THE SUBJECT ALLOTMENT WILL BE UNDERTAKEN AND COMPACTED IN ACCORDANCE WITH THE PROVISIONS OF AS3798-2007 TABLES 5.1 AND 8.1 UNDER
- ALL CIVIL SERVICES SHOWN ARE FOR INFORMATION PURPOSES ONLY AND ARE NOT REQUIRED UNDER THE PROVISIONS OF THE LAND SALES ACT. THE LOCATION OF SERVICES IS SUBJECT TO CHANGE WITHOUT NOTICE. IT IS THE PURCHASER'S RESPONSIBILITY TO CONFIRM THE LOCATION OF THE SERVICES BY FIELD SURVEY.
- FUTURE LOTS ARE INDICATIVE ONLY AND ARE SUBJECT TO CHANGE AT THE DEVELOPER'S ABSOLUTE DISCRETION.

Scale 1:400 - Lengths are in Metres. 5 10 15 20 25 30 35 40 45 50 55 0

The dimensions and areas shown hereon are subject to field survey and also to the requirements of Council and any other authority which may have requirements under any relevant legislation.

Contour Interval 0.5 Metres.

See draft plan SP327444 for more information.

Refer to City of Ipswich Minor Alteration to Development Approval 2834/2019/MAPDA/B dated 3 August 2022 for full details.

Operation Works Approval TBD.

This note is an integral part of this plan.

DISCLOSURE PLAN

Description

PROPOSED LOT 173 CADENCE RIPLEY LAND AT BINNIES ROAD **RIPLEY** LOT 905 ON SP327443

Scale in Metres 1:400 at A4

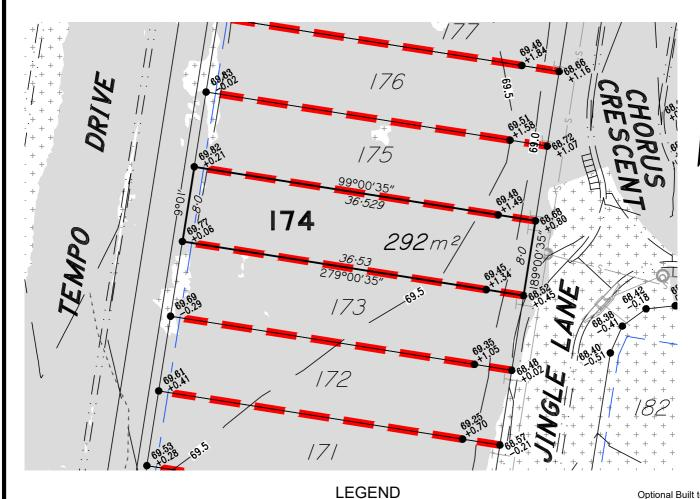
Norris Clarke & O'Brien Pty Ltd Licensed Surveyors Town Planners Development Consultants

Level 1 - Aldi Centre, 12 Bishop Street
Kelvin Grove QLD 4059
ph: 07 3012 0000 fax: 07 3012 0099
email: info@ncob.com.au
ACN 056 870 770 ABN 15 056 870 770

Digital File 10935DP—4A.DWG

AVJennings[®]





18

Design Contours

Area of Fill Area of Cut


Allotment Level (-) Depth of cut Allotment Level

(+) Height of fill

Masonry Block Wall Retaining Wall Single Tier Concrete Sleeper Retaining Wall Two Tier Concrete Sleeper Retaining Wall Optional Built to Boundary Wall (Refer to BDA Arch Plan 427400 SK08-O) Batter/Bank

Building Location Envelope (Setbacks) Indicative Driveway Location Only

- ALLOTMENTS MAY HAVE BEEN TRIMMED, RESHAPED AND TOPSOIL RESPREAD. ANY EARTHWORKS OR FILL ASSOCIATED WITH THOSE WORKS IS NOT SHOWN AND HAS NOT BEEN SUBJECT TO ENGINEERING COMPACTION REQUIREMENTS. IT IS ANTICIPATED THE DEPTH OF SUCH WORKS WOULD NOT EXCEED 450mm, HOWEVER, ISOLATED AREAS GREATER THAN THAT DEPTH MAY OCCUR.
- IT IS THE PURCHASER'S RESPONSIBILITY TO ARRANGE THEIR OWN INDEPENDENT GEOTECHNICAL TESTING ON A FILLED OR ANY ALLOTMENT TO DETERMINE FOUNDATION REQUIREMENTS PRIOR TO CONSTRUCTION.
- IT IS THE PURCHASER'S RESPONSIBILITY TO OBTAIN THE ACCURATE LOCATION OF SERVICES FROM THE LOCAL AUTHORITY.
- THE DIMENSIONS AND AREAS SHOWN ON THIS PLAN ARE SUBJECT TO FINAL COUNCIL SEALING APPROVAL AND REGISTRATION IN THE DEPARTMENT OF RESOURCES.
- EARTHWORKS FILL ON THE SUBJECT ALLOTMENT WILL BE UNDERTAKEN AND COMPACTED IN ACCORDANCE WITH THE PROVISIONS OF AS3798-2007 TABLES 5.1 AND 8.1 UNDER
- ALL CIVIL SERVICES SHOWN ARE FOR INFORMATION PURPOSES ONLY AND ARE NOT REQUIRED UNDER THE PROVISIONS OF THE LAND SALES ACT. THE LOCATION OF SERVICES IS SUBJECT TO CHANGE WITHOUT NOTICE. IT IS THE PURCHASER'S RESPONSIBILITY TO CONFIRM THE LOCATION OF THE SERVICES BY FIELD SURVEY.
- FUTURE LOTS ARE INDICATIVE ONLY AND ARE SUBJECT TO CHANGE AT THE DEVELOPER'S ABSOLUTE DISCRETION.



The dimensions and areas shown hereon are subject to field survey and also to the requirements of Council and any other authority which may have requirements under any relevant legislation.

Contour Interval 0.5 Metres.

See draft plan SP327444 for more information.

Refer to City of Ipswich Minor Alteration to Development Approval 2834/2019/MAPDA/B dated 3 August 2022 for full details.

Operation Works Approval TBD.

This note is an integral part of this plan.

DISCLOSURE PLAN

Description

PROPOSED LOT 174 CADENCE RIPLEY LAND AT BINNIES ROAD **RIPLEY** LOT 905 ON SP327443

Scale in Metres 1:400 at A4 Norris Clarke & O'Brien Pty Ltd

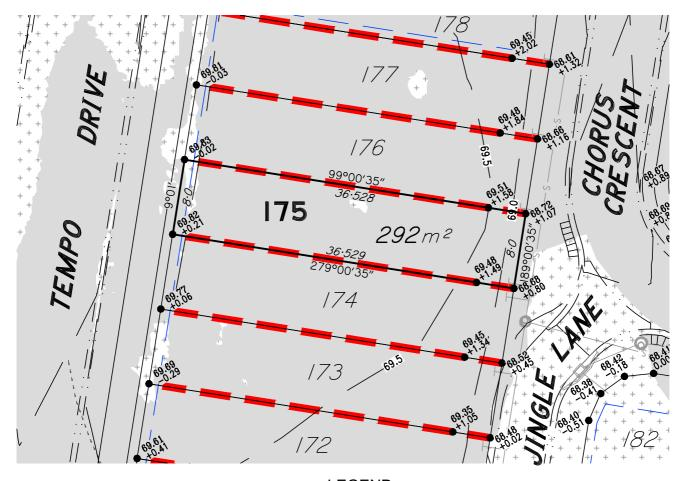
Licensed Surveyors Town Planners **Development Consultants**

Level 1 - Aldi Centre, 12 Bishop Street
Kelvin Grove QLD 4059
ph: 07 3012 0000 fax: 07 3012 0099
email: info@ncob.com.au
ACN 056 870 770 ABN 15 056 870 770

Digital File 10935DP—4A.DWG

AVJennings[®]





LEGEND

18

Design Contours Area of Fill

Area of Cut

Allotment Level (-) Depth of cut

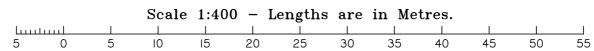
Allotment Level (+) Height of fill

Masonry Block Wall Retaining Wall Single Tier Concrete Sleeper Retaining Wall Two Tier Concrete Sleeper Retaining Wall

Optional Built to Boundary Wall (Refer to BDA Arch Plan 427400 SK08-O) Batter/Bank

Building Location Envelope (Setbacks) Indicative Driveway Location Only

- ALLOTMENTS MAY HAVE BEEN TRIMMED, RESHAPED AND TOPSOIL RESPREAD. ANY EARTHWORKS OR FILL ASSOCIATED WITH THOSE WORKS IS NOT SHOWN AND HAS NOT BEEN SUBJECT TO ENGINEERING COMPACTION REQUIREMENTS. IT IS ANTICIPATED THE DEPTH OF SUCH WORKS WOULD NOT EXCEED 450mm, HOWEVER, ISOLATED AREAS GREATER THAN THAT DEPTH MAY OCCUR.
- IT IS THE PURCHASER'S RESPONSIBILITY TO ARRANGE THEIR OWN INDEPENDENT GEOTECHNICAL TESTING ON A FILLED OR ANY ALLOTMENT TO DETERMINE FOUNDATION REQUIREMENTS PRIOR TO CONSTRUCTION.
- IT IS THE PURCHASER'S RESPONSIBILITY TO OBTAIN THE ACCURATE LOCATION OF SERVICES FROM THE LOCAL AUTHORITY.
- THE DIMENSIONS AND AREAS SHOWN ON THIS PLAN ARE SUBJECT TO FINAL COUNCIL SEALING APPROVAL AND REGISTRATION IN THE DEPARTMENT OF RESOURCES.
- EARTHWORKS FILL ON THE SUBJECT ALLOTMENT WILL BE UNDERTAKEN AND COMPACTED IN ACCORDANCE WITH THE PROVISIONS OF AS3798-2007 TABLES 5.1 AND 8.1 UNDER
- ALL CIVIL SERVICES SHOWN ARE FOR INFORMATION PURPOSES ONLY AND ARE NOT REQUIRED UNDER THE PROVISIONS OF THE LAND SALES ACT. THE LOCATION OF SERVICES IS SUBJECT TO CHANGE WITHOUT NOTICE. IT IS THE PURCHASER'S RESPONSIBILITY TO CONFIRM THE LOCATION OF THE SERVICES BY FIELD SURVEY.
- FUTURE LOTS ARE INDICATIVE ONLY AND ARE SUBJECT TO CHANGE AT THE DEVELOPER'S ABSOLUTE DISCRETION.



The dimensions and areas shown hereon are subject to field survey and also to the requirements of Council and any other authority which may have requirements under any relevant legislation.

Contour Interval 0.5 Metres.

See draft plan SP327444 for more information.

Refer to City of Ipswich Minor Alteration to Development Approval 2834/2019/MAPDA/B dated 3 August 2022 for full details.

Operation Works Approval TBD.

This note is an integral part of this plan.

DISCLOSURE PLAN

Description

PROPOSED LOT 175 CADENCE RIPLEY LAND AT BINNIES ROAD **RIPLEY** LOT 905 ON SP327443

Scale in Metres 1:400 at A4

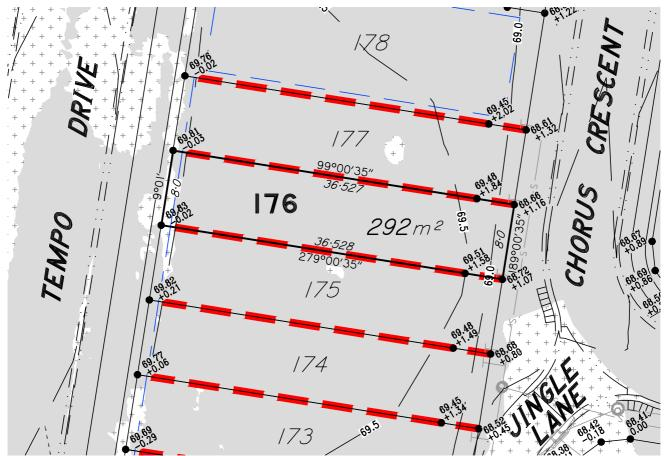
Norris Clarke & O'Brien Pty Ltd Licensed Surveyors Town Planners Development Consultants

Level 1 - Aldi Centre, 12 Bishop Street
Kelvin Grove QLD 4059
ph: 07 3012 0000 fax: 07 3012 0099
email: info@ncob.com.au
ACN 056 870 770 ABN 15 056 870 770

Digital File 10935DP—4A.DWG

AVJennings[®]







Two Tier Concrete Sleeper Retaining Wall

- ALLOTMENTS MAY HAVE BEEN TRIMMED, RESHAPED AND TOPSOIL RESPREAD. ANY EARTHWORKS OR FILL ASSOCIATED WITH THOSE WORKS IS NOT SHOWN AND HAS NOT BEEN SUBJECT TO ENGINEERING COMPACTION REQUIREMENTS. IT IS ANTICIPATED THE DEPTH OF SUCH WORKS WOULD NOT EXCEED 450mm, HOWEVER, ISOLATED AREAS GREATER THAN THAT DEPTH MAY OCCUR.
- IT IS THE PURCHASER'S RESPONSIBILITY TO ARRANGE THEIR OWN INDEPENDENT GEOTECHNICAL TESTING ON A FILLED OR ANY ALLOTMENT TO DETERMINE FOUNDATION REQUIREMENTS PRIOR TO CONSTRUCTION.
- IT IS THE PURCHASER'S RESPONSIBILITY TO OBTAIN THE ACCURATE LOCATION OF SERVICES FROM THE LOCAL AUTHORITY.

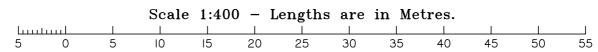
Allotment Level

(-) Depth of cut

Allotment Level

(+) Height of fill

- THE DIMENSIONS AND AREAS SHOWN ON THIS PLAN ARE SUBJECT TO FINAL COUNCIL SEALING APPROVAL AND REGISTRATION IN THE DEPARTMENT OF RESOURCES.
- EARTHWORKS FILL ON THE SUBJECT ALLOTMENT WILL BE UNDERTAKEN AND COMPACTED IN ACCORDANCE WITH THE PROVISIONS OF AS3798-2007 TABLES 5.1 AND 8.1 UNDER
- ALL CIVIL SERVICES SHOWN ARE FOR INFORMATION PURPOSES ONLY AND ARE NOT REQUIRED UNDER THE PROVISIONS OF THE LAND SALES ACT. THE LOCATION OF SERVICES IS SUBJECT TO CHANGE WITHOUT NOTICE. IT IS THE PURCHASER'S RESPONSIBILITY TO CONFIRM THE LOCATION OF THE SERVICES BY FIELD SURVEY.
- FUTURE LOTS ARE INDICATIVE ONLY AND ARE SUBJECT TO CHANGE AT THE DEVELOPER'S ABSOLUTE DISCRETION.



The dimensions and areas shown hereon are subject to field survey and also to the requirements of Council and any other authority which may have requirements under any relevant legislation.

Contour Interval 0.5 Metres.

18

Design Contours

Area of Fill

Area of Cut

See draft plan SP327444 for more information.

Refer to City of Ipswich Minor Alteration to Development Approval 2834/2019/MAPDA/B dated 3 August 2022 for full details.

Operation Works Approval TBD.

This note is an integral part of this plan.

DISCLOSURE PLAN

Description

PROPOSED LOT 176 CADENCE RIPLEY LAND AT BINNIES ROAD **RIPLEY** LOT 905 ON SP327443

Scale in Metres 1:400 at A4 Norris Clarke & O'Brien Pty Ltd

Licensed Surveyors Town Planners **Development Consultants**

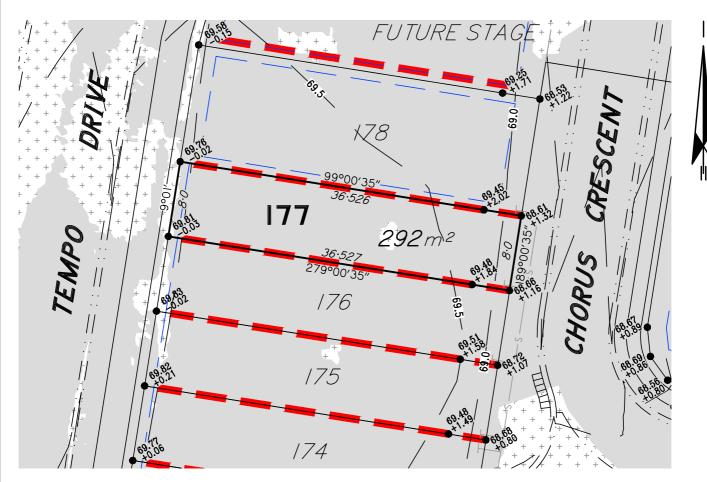
Indicative Driveway Location Only

Level 1 - Aldi Centre, 12 Bishop Street
Kelvin Grove QLD 4059
ph: 07 3012 0000 fax: 07 3012 0099
email: info@ncob.com.au
ACN 056 870 770 ABN 15 056 870 770

Digital File 10935DP—4A.DWG

AVJennings[®]





LEGEND

18

Design Contours Area of Fill

Area of Cut

Allotment Level (-) Depth of cut Allotment Level (+) Height of fill


Masonry Block Wall Retaining Wall Single Tier Concrete Sleeper Retaining Wall Two Tier Concrete Sleeper Retaining Wall



Optional Built to Boundary Wall (Refer to BDA Arch Plan 427400 SK08-O)

Batter/Bank **Building Location** Envelope (Setbacks) Indicative Driveway Location Only

- ALLOTMENTS MAY HAVE BEEN TRIMMED, RESHAPED AND TOPSOIL RESPREAD. ANY EARTHWORKS OR FILL ASSOCIATED WITH THOSE WORKS IS NOT SHOWN AND HAS NOT BEEN SUBJECT TO ENGINEERING COMPACTION REQUIREMENTS. IT IS ANTICIPATED THE DEPTH OF SUCH WORKS WOULD NOT EXCEED 450mm, HOWEVER, ISOLATED AREAS GREATER THAN THAT DEPTH MAY OCCUR.
- IT IS THE PURCHASER'S RESPONSIBILITY TO ARRANGE THEIR OWN INDEPENDENT GEOTECHNICAL TESTING ON A FILLED OR ANY ALLOTMENT TO DETERMINE FOUNDATION REQUIREMENTS PRIOR TO CONSTRUCTION.
- IT IS THE PURCHASER'S RESPONSIBILITY TO OBTAIN THE ACCURATE LOCATION OF SERVICES FROM THE LOCAL AUTHORITY.
- THE DIMENSIONS AND AREAS SHOWN ON THIS PLAN ARE SUBJECT TO FINAL COUNCIL SEALING APPROVAL AND REGISTRATION IN THE DEPARTMENT OF RESOURCES.
- EARTHWORKS FILL ON THE SUBJECT ALLOTMENT WILL BE UNDERTAKEN AND COMPACTED IN ACCORDANCE WITH THE PROVISIONS OF AS3798-2007 TABLES 5.1 AND 8.1 UNDER
- ALL CIVIL SERVICES SHOWN ARE FOR INFORMATION PURPOSES ONLY AND ARE NOT REQUIRED UNDER THE PROVISIONS OF THE LAND SALES ACT. THE LOCATION OF SERVICES IS SUBJECT TO CHANGE WITHOUT NOTICE. IT IS THE PURCHASER'S RESPONSIBILITY TO CONFIRM THE LOCATION OF THE SERVICES BY FIELD SURVEY.
- FUTURE LOTS ARE INDICATIVE ONLY AND ARE SUBJECT TO CHANGE AT THE DEVELOPER'S ABSOLUTE DISCRETION.



The dimensions and areas shown hereon are subject to field survey and also to the requirements of Council and any other authority which may have requirements under any relevant legislation.

Contour Interval 0.5 Metres.

See draft plan SP327444 for more information.

Refer to City of Ipswich Minor Alteration to Development Approval 2834/2019/MAPDA/B dated 3 August 2022 for full details.

Operation Works Approval TBD.

This note is an integral part of this plan.

DISCLOSURE PLAN

Description

PROPOSED LOT 177 CADENCE RIPLEY LAND AT BINNIES ROAD **RIPLEY** LOT 905 ON SP327443

Scale in Metres 1:400 at A4

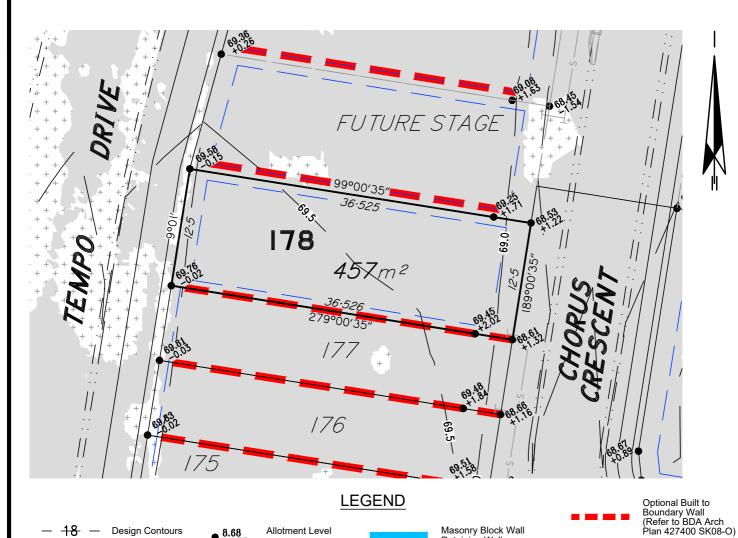
Norris Clarke & O'Brien Pty Ltd Licensed Surveyors Town Planners **Development Consultants**

Level 1 - Aldi Centre, 12 Bishop Street
Kelvin Grove QLD 4059
ph: 07 3012 0000 fax: 07 3012 0099
email: info@ncob.com.au
ACN 056 870 770 ABN 15 056 870 770

Digital File 10935DP—4A.DWG

AVJennings[®]





ALLOTMENTS MAY HAVE BEEN TRIMMED, RESHAPED AND TOPSOIL RESPREAD. ANY EARTHWORKS OR FILL ASSOCIATED WITH THOSE WORKS IS NOT SHOWN AND HAS NOT BEEN SUBJECT TO ENGINEERING COMPACTION REQUIREMENTS. IT IS ANTICIPATED THE DEPTH OF SUCH WORKS WOULD NOT EXCEED 450mm, HOWEVER, ISOLATED AREAS GREATER THAN THAT DEPTH MAY OCCUR.

Masonry Block Wall

Single Tier Concrete

Sleeper Retaining Wall

Two Tier Concrete Sleeper Retaining Wall

Retaining Wall

- IT IS THE PURCHASER'S RESPONSIBILITY TO ARRANGE THEIR OWN INDEPENDENT GEOTECHNICAL TESTING ON A FILLED OR ANY ALLOTMENT TO DETERMINE FOUNDATION REQUIREMENTS PRIOR TO CONSTRUCTION.
- IT IS THE PURCHASER'S RESPONSIBILITY TO OBTAIN THE ACCURATE LOCATION OF SERVICES FROM THE LOCAL AUTHORITY.

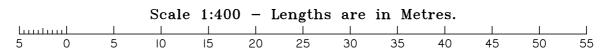
Allotment Level

(-) Depth of cut

Allotment Level

(+) Height of fill

- THE DIMENSIONS AND AREAS SHOWN ON THIS PLAN ARE SUBJECT TO FINAL COUNCIL SEALING APPROVAL AND REGISTRATION IN THE DEPARTMENT OF RESOURCES.
- EARTHWORKS FILL ON THE SUBJECT ALLOTMENT WILL BE UNDERTAKEN AND COMPACTED IN ACCORDANCE WITH THE PROVISIONS OF AS3798-2007 TABLES 5.1 AND 8.1 UNDER
- ALL CIVIL SERVICES SHOWN ARE FOR INFORMATION PURPOSES ONLY AND ARE NOT REQUIRED UNDER THE PROVISIONS OF THE LAND SALES ACT. THE LOCATION OF SERVICES IS SUBJECT TO CHANGE WITHOUT NOTICE. IT IS THE PURCHASER'S RESPONSIBILITY TO CONFIRM THE LOCATION OF THE SERVICES BY FIELD SURVEY.
- FUTURE LOTS ARE INDICATIVE ONLY AND ARE SUBJECT TO CHANGE AT THE DEVELOPER'S ABSOLUTE DISCRETION.



The dimensions and areas shown hereon are subject to field survey and also to the requirements of Council and any other authority which may have requirements under any relevant legislation.

Contour Interval 0.5 Metres.

18

Design Contours

Area of Fill

Area of Cut

See draft plan SP327444 for more information.

Refer to City of Ipswich Minor Alteration to Development Approval 2834/2019/MAPDA/B dated 3 August 2022 for full details.

Operation Works Approval TBD.

This note is an integral part of this plan.

DISCLOSURE PLAN

Description

PROPOSED LOT 178 CADENCE RIPLEY LAND AT BINNIES ROAD **RIPLEY** LOT 905 ON SP327443

Scale in Metres 1:400 at A4

Norris Clarke & O'Brien Pty Ltd Licensed Surveyors Town Planners **Development Consultants**

Batter/Bank

Building Location

Envelope (Setbacks)

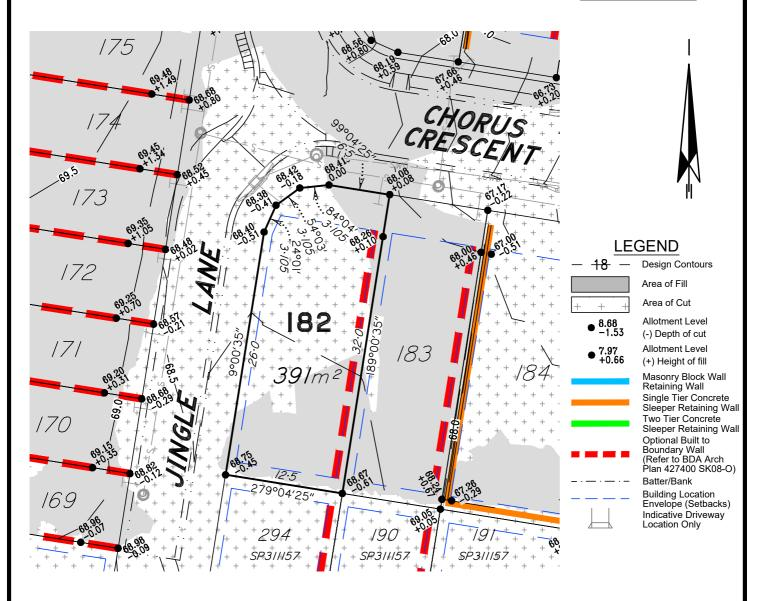
Indicative Driveway Location Only

Level 1 - Aldi Centre, 12 Bishop Street
Kelvin Grove QLD 4059
ph: 07 3012 0000 fax: 07 3012 0099
email: info@ncob.com.au
ACN 056 870 770 ABN 15 056 870 770

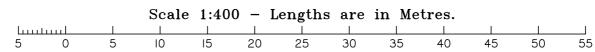
Digital File 10935DP—4A.DWG

AVJennings[®]





- ALLOTMENTS MAY HAVE BEEN TRIMMED, RESHAPED AND TOPSOIL RESPREAD. ANY EARTHWORKS OR FILL ASSOCIATED WITH THOSE WORKS IS NOT SHOWN AND HAS NOT BEEN SUBJECT TO ENGINEERING COMPACTION REQUIREMENTS. IT IS ANTICIPATED THE DEPTH OF SUCH WORKS WOULD NOT EXCEED 450mm, HOWEVER, ISOLATED AREAS GREATER THAN THAT DEPTH MAY OCCUR.
- IT IS THE PURCHASER'S RESPONSIBILITY TO ARRANGE THEIR OWN INDEPENDENT GEOTECHNICAL TESTING ON A FILLED OR ANY ALLOTMENT TO DETERMINE FOUNDATION REQUIREMENTS PRIOR TO CONSTRUCTION.
- IT IS THE PURCHASER'S RESPONSIBILITY TO OBTAIN THE ACCURATE LOCATION OF SERVICES FROM THE LOCAL AUTHORITY.
- THE DIMENSIONS AND AREAS SHOWN ON THIS PLAN ARE SUBJECT TO FINAL COUNCIL SEALING APPROVAL AND REGISTRATION IN THE DEPARTMENT OF RESOURCES.
- EARTHWORKS FILL ON THE SUBJECT ALLOTMENT WILL BE UNDERTAKEN AND COMPACTED IN ACCORDANCE WITH THE PROVISIONS OF AS3798-2007 TABLES 5.1 AND 8.1 UNDER
- ALL CIVIL SERVICES SHOWN ARE FOR INFORMATION PURPOSES ONLY AND ARE NOT REQUIRED UNDER THE PROVISIONS OF THE LAND SALES ACT. THE LOCATION OF SERVICES IS SUBJECT TO CHANGE WITHOUT NOTICE. IT IS THE PURCHASER'S RESPONSIBILITY TO CONFIRM THE LOCATION OF THE SERVICES BY FIELD SURVEY.
- FUTURE LOTS ARE INDICATIVE ONLY AND ARE SUBJECT TO CHANGE AT THE DEVELOPER'S ABSOLUTE DISCRETION.



The dimensions and areas shown hereon are subject to field survey and also to the requirements of Council and any other authority which may have requirements under any relevant legislation.

Contour Interval 0.5 Metres.

See draft plan SP327444 for more information.

Refer to City of Ipswich Minor Alteration to Development Approval 2834/2019/MAPDA/B dated 3 August 2022 for full details.

Operation Works Approval TBD.

This note is an integral part of this plan.

DISCLOSURE PLAN

Description

PROPOSED LOT 182 CADENCE RIPLEY LAND AT BINNIES ROAD **RIPLEY**

LOT 905 ON SP327443

Scale in Metres 1:400 at A4 Norris Clarke & O'Brien Pty Ltd

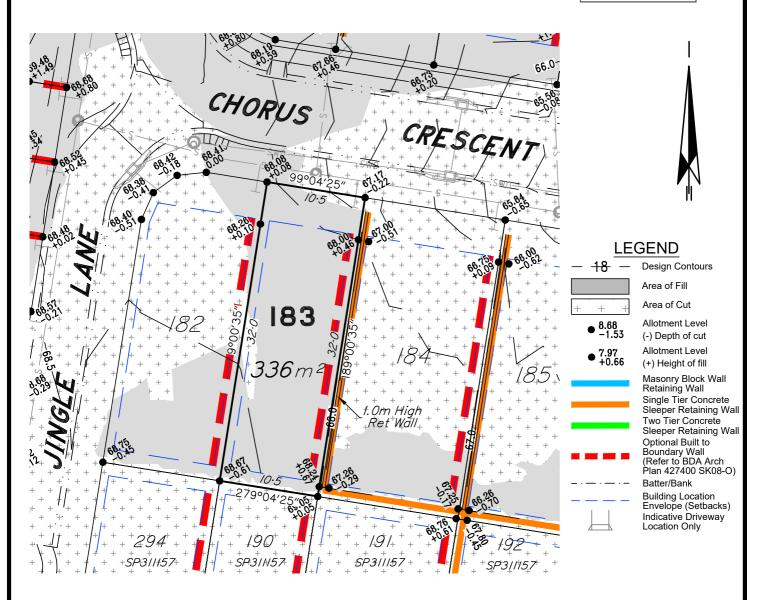
Licensed Surveyors Town Planners Development Consultants

Level 1 - Aldi Centre, 12 Bishop Street Level 1 - Aidl centre, 12 Bisnop Street Kelvin Grove QLD 4059 ph: 07 3012 0000 fax: 07 3012 0099 email: info@ncob.com.au ACN 056 870 770 ABN 15 056 870 770

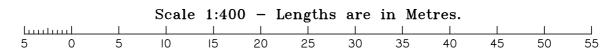
Digital File 10935DP—4A.DWG

AVJennings[®]





- ALLOTMENTS MAY HAVE BEEN TRIMMED, RESHAPED AND TOPSOIL RESPREAD. ANY EARTHWORKS OR FILL ASSOCIATED WITH THOSE WORKS IS NOT SHOWN AND HAS NOT BEEN SUBJECT TO ENGINEERING COMPACTION REQUIREMENTS. IT IS ANTICIPATED THE DEPTH OF SUCH WORKS WOULD NOT EXCEED 450mm, HOWEVER, ISOLATED AREAS GREATER THAN THAT DEPTH MAY OCCUR.
- IT IS THE PURCHASER'S RESPONSIBILITY TO ARRANGE THEIR OWN INDEPENDENT GEOTECHNICAL TESTING ON A FILLED OR ANY ALLOTMENT TO DETERMINE FOUNDATION REQUIREMENTS PRIOR TO CONSTRUCTION.
- IT IS THE PURCHASER'S RESPONSIBILITY TO OBTAIN THE ACCURATE LOCATION OF SERVICES FROM THE LOCAL AUTHORITY.
- THE DIMENSIONS AND AREAS SHOWN ON THIS PLAN ARE SUBJECT TO FINAL COUNCIL SEALING APPROVAL AND REGISTRATION IN THE DEPARTMENT OF RESOURCES.
- EARTHWORKS FILL ON THE SUBJECT ALLOTMENT WILL BE UNDERTAKEN AND COMPACTED IN ACCORDANCE WITH THE PROVISIONS OF AS3798-2007 TABLES 5.1 AND 8.1 UNDER
- ALL CIVIL SERVICES SHOWN ARE FOR INFORMATION PURPOSES ONLY AND ARE NOT REQUIRED UNDER THE PROVISIONS OF THE LAND SALES ACT. THE LOCATION OF SERVICES IS SUBJECT TO CHANGE WITHOUT NOTICE. IT IS THE PURCHASER'S RESPONSIBILITY TO CONFIRM THE LOCATION OF THE SERVICES BY FIELD SURVEY.
- FUTURE LOTS ARE INDICATIVE ONLY AND ARE SUBJECT TO CHANGE AT THE DEVELOPER'S ABSOLUTE DISCRETION.



The dimensions and areas shown hereon are subject to field survey and also to the requirements of Council and any other authority which may have requirements under any relevant legislation.

Contour Interval 0.5 Metres.

See draft plan SP327444 for more information.

Refer to City of Ipswich Minor Alteration to Development Approval 2834/2019/MAPDA/B dated 3 August 2022 for full details.

Operation Works Approval TBD.

This note is an integral part of this plan.

DISCLOSURE PLAN

Description

PROPOSED LOT 183 CADENCE RIPLEY LAND AT BINNIES ROAD **RIPLEY** LOT 905 ON SP327443

Scale in Metres 1:400 at A4

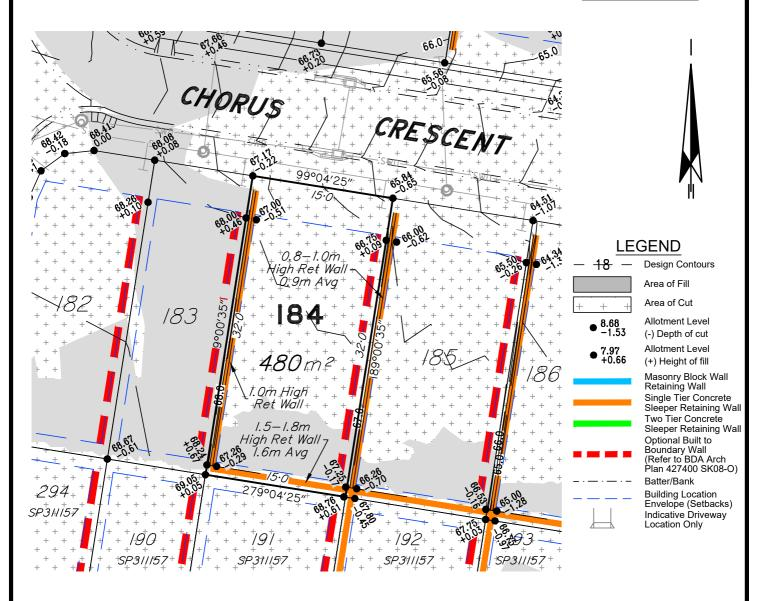
Norris Clarke & O'Brien Pty Ltd Licensed Surveyors Town Planners Development Consultants

Level 1 - Aldi Centre, 12 Bishop Street Level 1 - Aud Centre, 12 Bisnop Street Kelvin Grove QLD 4059 ph: 07 3012 0000 fax: 07 3012 0099 email: info@ncob.com.au ACN 056 870 770 ABN 15 056 870 770

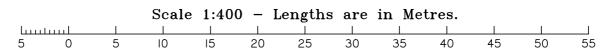
Digital File 10935DP-4A.DWG

AVJennings[®]





- ALLOTMENTS MAY HAVE BEEN TRIMMED, RESHAPED AND TOPSOIL RESPREAD. ANY EARTHWORKS OR FILL ASSOCIATED WITH THOSE WORKS IS NOT SHOWN AND HAS NOT BEEN SUBJECT TO ENGINEERING COMPACTION REQUIREMENTS. IT IS ANTICIPATED THE DEPTH OF SUCH WORKS WOULD NOT EXCEED 450mm, HOWEVER, ISOLATED AREAS GREATER THAN THAT DEPTH MAY OCCUR.
- IT IS THE PURCHASER'S RESPONSIBILITY TO ARRANGE THEIR OWN INDEPENDENT GEOTECHNICAL TESTING ON A FILLED OR ANY ALLOTMENT TO DETERMINE FOUNDATION REQUIREMENTS PRIOR TO CONSTRUCTION.
- IT IS THE PURCHASER'S RESPONSIBILITY TO OBTAIN THE ACCURATE LOCATION OF SERVICES FROM THE LOCAL AUTHORITY.
- THE DIMENSIONS AND AREAS SHOWN ON THIS PLAN ARE SUBJECT TO FINAL COUNCIL SEALING APPROVAL AND REGISTRATION IN THE DEPARTMENT OF RESOURCES.
- EARTHWORKS FILL ON THE SUBJECT ALLOTMENT WILL BE UNDERTAKEN AND COMPACTED IN ACCORDANCE WITH THE PROVISIONS OF AS3798-2007 TABLES 5.1 AND 8.1 UNDER
- ALL CIVIL SERVICES SHOWN ARE FOR INFORMATION PURPOSES ONLY AND ARE NOT REQUIRED UNDER THE PROVISIONS OF THE LAND SALES ACT. THE LOCATION OF SERVICES IS SUBJECT TO CHANGE WITHOUT NOTICE. IT IS THE PURCHASER'S RESPONSIBILITY TO CONFIRM THE LOCATION OF THE SERVICES BY FIELD SURVEY.
- FUTURE LOTS ARE INDICATIVE ONLY AND ARE SUBJECT TO CHANGE AT THE DEVELOPER'S ABSOLUTE DISCRETION.



The dimensions and areas shown hereon are subject to field survey and also to the requirements of Council and any other authority which may have requirements under any relevant legislation.

Contour Interval 0.5 Metres.

See draft plan SP327444 for more information.

Refer to City of Ipswich Minor Alteration to Development Approval 2834/2019/MAPDA/B dated 3 August 2022 for full details.

Operation Works Approval TBD.

This note is an integral part of this plan.

DISCLOSURE PLAN

Description

PROPOSED LOT 184 CADENCE RIPLEY LAND AT BINNIES ROAD **RIPLEY** LOT 905 ON SP327443

Scale in Metres 1:400 at A4

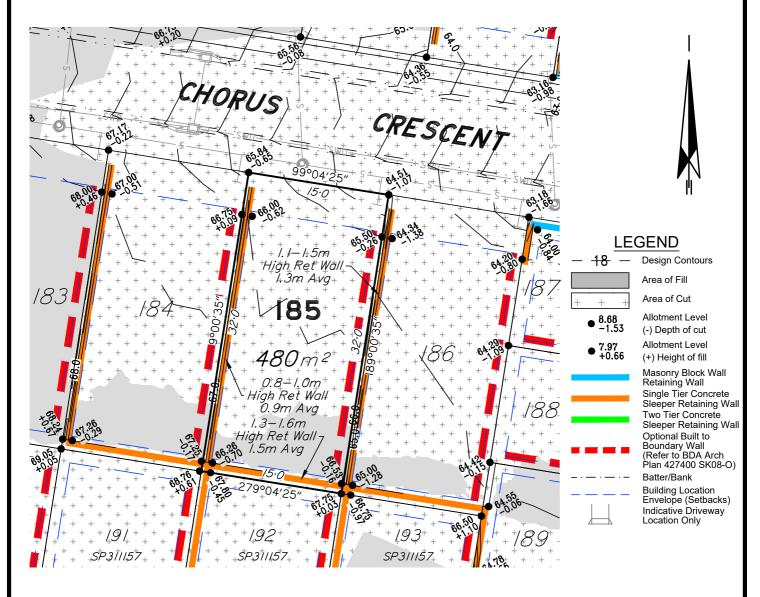
Norris Clarke & O'Brien Pty Ltd Licensed Surveyors Town Planners Development Consultants

Level 1 - Aldi Centre, 12 Bishop Street Level 1 - Aud Centre, 12 Bisnop Street Kelvin Grove QLD 4059 ph: 07 3012 0000 fax: 07 3012 0099 email: info@ncob.com.au ACN 056 870 770 ABN 15 056 870 770

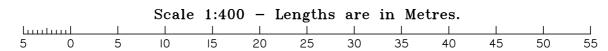
Digital File 10935DP—4A.DWG

AVJennings[®]





- ALLOTMENTS MAY HAVE BEEN TRIMMED, RESHAPED AND TOPSOIL RESPREAD. ANY EARTHWORKS OR FILL ASSOCIATED WITH THOSE WORKS IS NOT SHOWN AND HAS NOT BEEN SUBJECT TO ENGINEERING COMPACTION REQUIREMENTS. IT IS ANTICIPATED THE DEPTH OF SUCH WORKS WOULD NOT EXCEED 450mm, HOWEVER, ISOLATED AREAS GREATER THAN THAT DEPTH MAY OCCUR.
- IT IS THE PURCHASER'S RESPONSIBILITY TO ARRANGE THEIR OWN INDEPENDENT GEOTECHNICAL TESTING ON A FILLED OR ANY ALLOTMENT TO DETERMINE FOUNDATION REQUIREMENTS PRIOR TO CONSTRUCTION.
- IT IS THE PURCHASER'S RESPONSIBILITY TO OBTAIN THE ACCURATE LOCATION OF SERVICES FROM THE LOCAL AUTHORITY.
- THE DIMENSIONS AND AREAS SHOWN ON THIS PLAN ARE SUBJECT TO FINAL COUNCIL SEALING APPROVAL AND REGISTRATION IN THE DEPARTMENT OF RESOURCES.
- EARTHWORKS FILL ON THE SUBJECT ALLOTMENT WILL BE UNDERTAKEN AND COMPACTED IN ACCORDANCE WITH THE PROVISIONS OF AS3798-2007 TABLES 5.1 AND 8.1 UNDER
- ALL CIVIL SERVICES SHOWN ARE FOR INFORMATION PURPOSES ONLY AND ARE NOT REQUIRED UNDER THE PROVISIONS OF THE LAND SALES ACT. THE LOCATION OF SERVICES IS SUBJECT TO CHANGE WITHOUT NOTICE. IT IS THE PURCHASER'S RESPONSIBILITY TO CONFIRM THE LOCATION OF THE SERVICES BY FIELD SURVEY.
- FUTURE LOTS ARE INDICATIVE ONLY AND ARE SUBJECT TO CHANGE AT THE DEVELOPER'S ABSOLUTE DISCRETION.



The dimensions and areas shown hereon are subject to field survey and also to the requirements of Council and any other authority which may have requirements under any relevant legislation.

Contour Interval 0.5 Metres.

See draft plan SP327444 for more information.

Refer to City of Ipswich Minor Alteration to Development Approval 2834/2019/MAPDA/B dated 3 August 2022 for full details.

Operation Works Approval TBD.

This note is an integral part of this plan.

DISCLOSURE PLAN

Description

PROPOSED LOT 185 CADENCE RIPLEY LAND AT BINNIES ROAD **RIPLEY** LOT 905 ON SP327443

Scale in Metres 1:400 at A4 Norris Clarke & O'Brien Pty Ltd

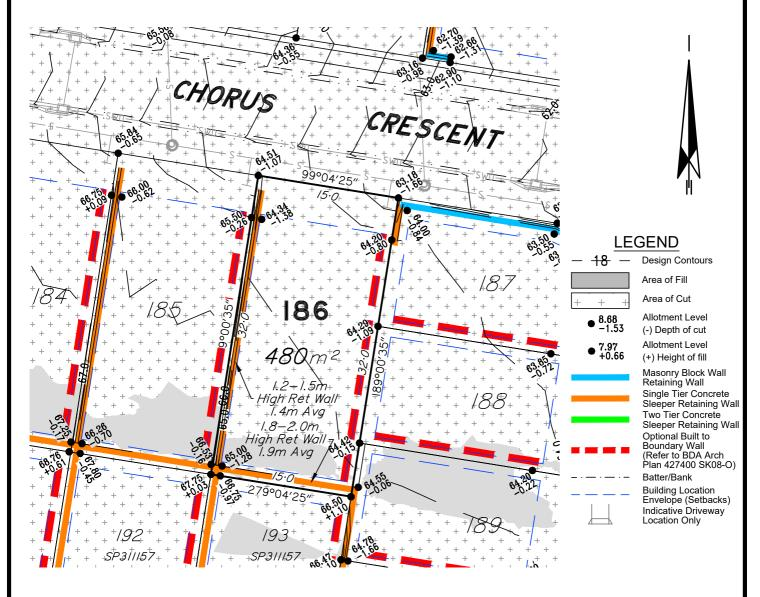
Licensed Surveyors Town Planners Development Consultants

Level 1 - Aldi Centre, 12 Bishop Street Level 1 - Aud Centre, 12 Bisnop Street Kelvin Grove QLD 4059 ph: 07 3012 0000 fax: 07 3012 0099 email: info@ncob.com.au ACN 056 870 770 ABN 15 056 870 770

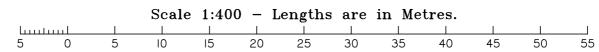
Digital File 10935DP-4A.DWG

AVJennings[®]





- ALLOTMENTS MAY HAVE BEEN TRIMMED, RESHAPED AND TOPSOIL RESPREAD. ANY EARTHWORKS OR FILL ASSOCIATED WITH THOSE WORKS IS NOT SHOWN AND HAS NOT BEEN SUBJECT TO ENGINEERING COMPACTION REQUIREMENTS. IT IS ANTICIPATED THE DEPTH OF SUCH WORKS WOULD NOT EXCEED 450mm, HOWEVER, ISOLATED AREAS GREATER THAN THAT DEPTH MAY OCCUR.
- IT IS THE PURCHASER'S RESPONSIBILITY TO ARRANGE THEIR OWN INDEPENDENT GEOTECHNICAL TESTING ON A FILLED OR ANY ALLOTMENT TO DETERMINE FOUNDATION REQUIREMENTS PRIOR TO CONSTRUCTION.
- IT IS THE PURCHASER'S RESPONSIBILITY TO OBTAIN THE ACCURATE LOCATION OF SERVICES FROM THE LOCAL AUTHORITY.
- THE DIMENSIONS AND AREAS SHOWN ON THIS PLAN ARE SUBJECT TO FINAL COUNCIL SEALING APPROVAL AND REGISTRATION IN THE DEPARTMENT OF RESOURCES.
- EARTHWORKS FILL ON THE SUBJECT ALLOTMENT WILL BE UNDERTAKEN AND COMPACTED IN ACCORDANCE WITH THE PROVISIONS OF AS3798-2007 TABLES 5.1 AND 8.1 UNDER
- ALL CIVIL SERVICES SHOWN ARE FOR INFORMATION PURPOSES ONLY AND ARE NOT REQUIRED UNDER THE PROVISIONS OF THE LAND SALES ACT. THE LOCATION OF SERVICES IS SUBJECT TO CHANGE WITHOUT NOTICE. IT IS THE PURCHASER'S RESPONSIBILITY TO CONFIRM THE LOCATION OF THE SERVICES BY FIELD SURVEY.
- FUTURE LOTS ARE INDICATIVE ONLY AND ARE SUBJECT TO CHANGE AT THE DEVELOPER'S ABSOLUTE DISCRETION.



The dimensions and areas shown hereon are subject to field survey and also to the requirements of Council and any other authority which may have requirements under any relevant legislation.

Contour Interval 0.5 Metres.

See draft plan SP327444 for more information.

Refer to City of Ipswich Minor Alteration to Development Approval 2834/2019/MAPDA/B dated 3 August 2022 for full details.

Operation Works Approval TBD.

This note is an integral part of this plan.

DISCLOSURE PLAN

Description

PROPOSED LOT 186 'CADENCE RIPLEY' LAND AT BINNIES ROAD **RIPLEY** LOT 905 ON SP327443

Scale in Metres 1:400 at A4

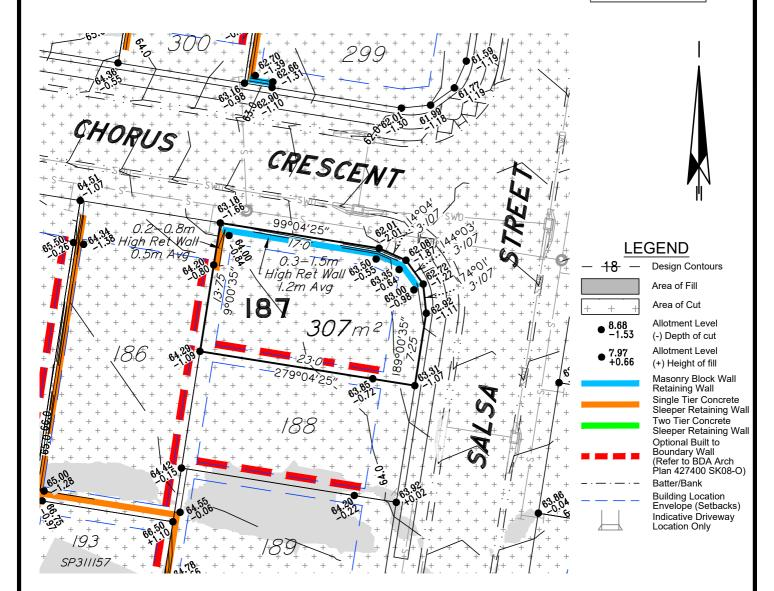
Norris Clarke & O'Brien Pty Ltd Licensed Surveyors Town Planners Development Consultants

Level 1 - Aldi Centre, 12 Bishop Street Level 1- Aud celler, 12 bishop order Kelvin Grove QLD 4059 ph: 07 3012 0000 fax: 07 3012 0099 email: info@ncob.com.au ACN 056 870 770 ABN 15 056 870 770

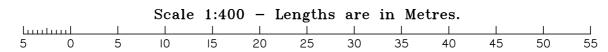
Digital File 10935DP-4A.DWG

AVJennings[®]





- ALLOTMENTS MAY HAVE BEEN TRIMMED, RESHAPED AND TOPSOIL RESPREAD. ANY EARTHWORKS OR FILL ASSOCIATED WITH THOSE WORKS IS NOT SHOWN AND HAS NOT BEEN SUBJECT TO ENGINEERING COMPACTION REQUIREMENTS. IT IS ANTICIPATED THE DEPTH OF SUCH WORKS WOULD NOT EXCEED 450mm, HOWEVER, ISOLATED AREAS GREATER THAN THAT DEPTH MAY OCCUR.
- IT IS THE PURCHASER'S RESPONSIBILITY TO ARRANGE THEIR OWN INDEPENDENT GEOTECHNICAL TESTING ON A FILLED OR ANY ALLOTMENT TO DETERMINE FOUNDATION REQUIREMENTS PRIOR TO CONSTRUCTION.
- IT IS THE PURCHASER'S RESPONSIBILITY TO OBTAIN THE ACCURATE LOCATION OF SERVICES FROM THE LOCAL AUTHORITY.
- THE DIMENSIONS AND AREAS SHOWN ON THIS PLAN ARE SUBJECT TO FINAL COUNCIL SEALING APPROVAL AND REGISTRATION IN THE DEPARTMENT OF RESOURCES.
- EARTHWORKS FILL ON THE SUBJECT ALLOTMENT WILL BE UNDERTAKEN AND COMPACTED IN ACCORDANCE WITH THE PROVISIONS OF AS3798-2007 TABLES 5.1 AND 8.1 UNDER
- ALL CIVIL SERVICES SHOWN ARE FOR INFORMATION PURPOSES ONLY AND ARE NOT REQUIRED UNDER THE PROVISIONS OF THE LAND SALES ACT. THE LOCATION OF SERVICES IS SUBJECT TO CHANGE WITHOUT NOTICE. IT IS THE PURCHASER'S RESPONSIBILITY TO CONFIRM THE LOCATION OF THE SERVICES BY FIELD SURVEY.
- FUTURE LOTS ARE INDICATIVE ONLY AND ARE SUBJECT TO CHANGE AT THE DEVELOPER'S ABSOLUTE DISCRETION.



The dimensions and areas shown hereon are subject to field survey and also to the requirements of Council and any other authority which may have requirements under any relevant legislation.

Contour Interval 0.5 Metres.

See draft plan SP327444 for more information.

Refer to City of Ipswich Minor Alteration to Development Approval 2834/2019/MAPDA/B dated 3 August 2022 for full details.

Operation Works Approval TBD.

This note is an integral part of this plan.

DISCLOSURE PLAN

Description

PROPOSED LOT 187 CADENCE RIPLEY LAND AT BINNIES ROAD **RIPLEY** LOT 905 ON SP327443

Scale in Metres 1:400 at A4

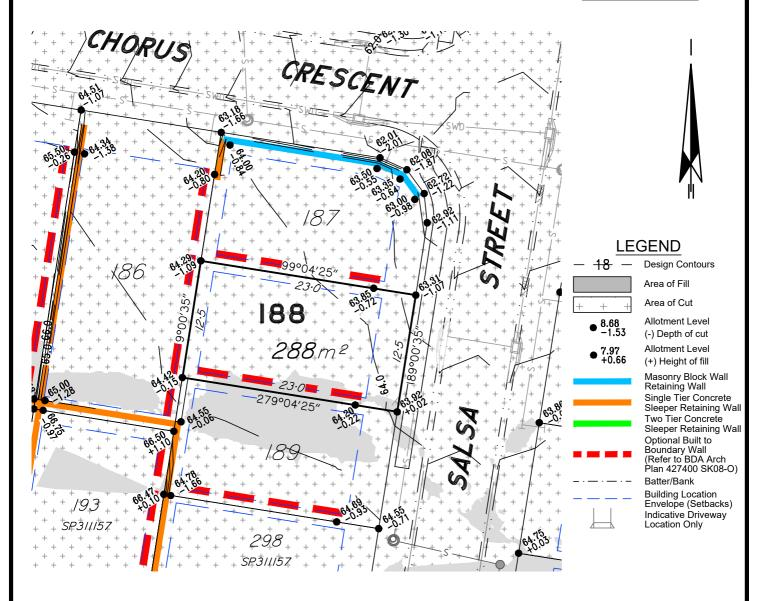
Norris Clarke & O'Brien Pty Ltd Licensed Surveyors Town Planners Development Consultants

Level 1 - Aldi Centre, 12 Bishop Street Level 1 - Aud Centre, 12 Bisnop Street Kelvin Grove QLD 4059 ph: 07 3012 0000 fax: 07 3012 0099 email: info@ncob.com.au ACN 056 870 770 ABN 15 056 870 770


Digital File 10935DP—4A.DWG

AVJennings[®]





- ALLOTMENTS MAY HAVE BEEN TRIMMED, RESHAPED AND TOPSOIL RESPREAD. ANY EARTHWORKS OR FILL ASSOCIATED WITH THOSE WORKS IS NOT SHOWN AND HAS NOT BEEN SUBJECT TO ENGINEERING COMPACTION REQUIREMENTS. IT IS ANTICIPATED THE DEPTH OF SUCH WORKS WOULD NOT EXCEED 450mm, HOWEVER, ISOLATED AREAS GREATER THAN THAT DEPTH MAY OCCUR.
- IT IS THE PURCHASER'S RESPONSIBILITY TO ARRANGE THEIR OWN INDEPENDENT GEOTECHNICAL TESTING ON A FILLED OR ANY ALLOTMENT TO DETERMINE FOUNDATION REQUIREMENTS PRIOR TO CONSTRUCTION.
- IT IS THE PURCHASER'S RESPONSIBILITY TO OBTAIN THE ACCURATE LOCATION OF SERVICES FROM THE LOCAL AUTHORITY.
- THE DIMENSIONS AND AREAS SHOWN ON THIS PLAN ARE SUBJECT TO FINAL COUNCIL SEALING APPROVAL AND REGISTRATION IN THE DEPARTMENT OF RESOURCES.
- EARTHWORKS FILL ON THE SUBJECT ALLOTMENT WILL BE UNDERTAKEN AND COMPACTED IN ACCORDANCE WITH THE PROVISIONS OF AS3798-2007 TABLES 5.1 AND 8.1 UNDER
- ALL CIVIL SERVICES SHOWN ARE FOR INFORMATION PURPOSES ONLY AND ARE NOT REQUIRED UNDER THE PROVISIONS OF THE LAND SALES ACT. THE LOCATION OF SERVICES IS SUBJECT TO CHANGE WITHOUT NOTICE. IT IS THE PURCHASER'S RESPONSIBILITY TO CONFIRM THE LOCATION OF THE SERVICES BY FIELD SURVEY.
- FUTURE LOTS ARE INDICATIVE ONLY AND ARE SUBJECT TO CHANGE AT THE DEVELOPER'S ABSOLUTE DISCRETION.



The dimensions and areas shown hereon are subject to field survey and also to the requirements of Council and any other authority which may have requirements under any relevant legislation.

Contour Interval 0.5 Metres.

See draft plan SP327444 for more information.

Refer to City of Ipswich Minor Alteration to Development Approval 2834/2019/MAPDA/B dated 3 August 2022 for full details.

Operation Works Approval TBD.

This note is an integral part of this plan.

DISCLOSURE PLAN

Description

PROPOSED LOT 188 CADENCE RIPLEY LAND AT BINNIES ROAD **RIPLEY** LOT 905 ON SP327443

Scale in Metres 1:400 at A4

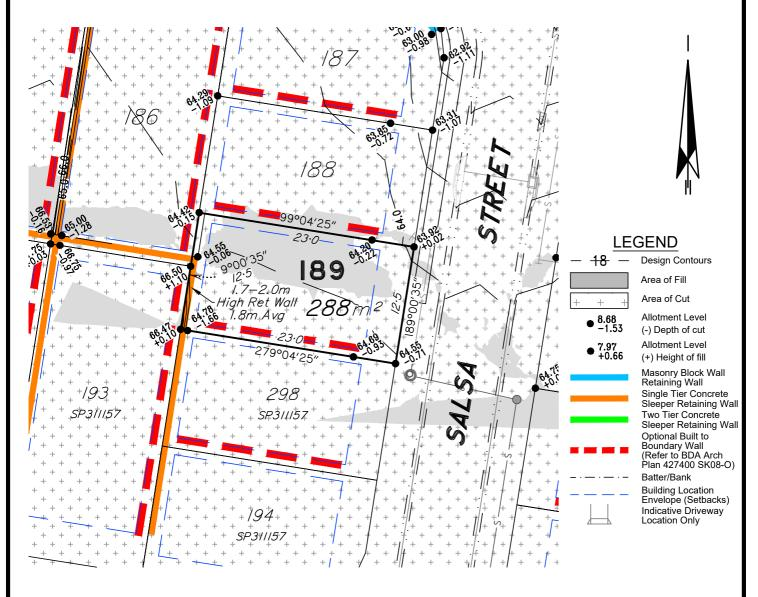
Norris Clarke & O'Brien Pty Ltd Licensed Surveyors Town Planners Development Consultants

Level 1 - Aldi Centre, 12 Bishop Street Level 1 - Aud Centre, 12 Bisnop Street Kelvin Grove QLD 4059 ph: 07 3012 0000 fax: 07 3012 0099 email: info@ncob.com.au ACN 056 870 770 ABN 15 056 870 770


Digital File 10935DP—4A.DWG

AVJennings[®]





- ALLOTMENTS MAY HAVE BEEN TRIMMED, RESHAPED AND TOPSOIL RESPREAD. ANY EARTHWORKS OR FILL ASSOCIATED WITH THOSE WORKS IS NOT SHOWN AND HAS NOT BEEN SUBJECT TO ENGINEERING COMPACTION REQUIREMENTS. IT IS ANTICIPATED THE DEPTH OF SUCH WORKS WOULD NOT EXCEED 450mm, HOWEVER, ISOLATED AREAS GREATER THAN THAT DEPTH MAY OCCUR.
- IT IS THE PURCHASER'S RESPONSIBILITY TO ARRANGE THEIR OWN INDEPENDENT GEOTECHNICAL TESTING ON A FILLED OR ANY ALLOTMENT TO DETERMINE FOUNDATION REQUIREMENTS PRIOR TO CONSTRUCTION.
- IT IS THE PURCHASER'S RESPONSIBILITY TO OBTAIN THE ACCURATE LOCATION OF SERVICES FROM THE LOCAL AUTHORITY.
- THE DIMENSIONS AND AREAS SHOWN ON THIS PLAN ARE SUBJECT TO FINAL COUNCIL SEALING APPROVAL AND REGISTRATION IN THE DEPARTMENT OF RESOURCES.
- EARTHWORKS FILL ON THE SUBJECT ALLOTMENT WILL BE UNDERTAKEN AND COMPACTED IN ACCORDANCE WITH THE PROVISIONS OF AS3798-2007 TABLES 5.1 AND 8.1 UNDER
- ALL CIVIL SERVICES SHOWN ARE FOR INFORMATION PURPOSES ONLY AND ARE NOT REQUIRED UNDER THE PROVISIONS OF THE LAND SALES ACT. THE LOCATION OF SERVICES IS SUBJECT TO CHANGE WITHOUT NOTICE. IT IS THE PURCHASER'S RESPONSIBILITY TO CONFIRM THE LOCATION OF THE SERVICES BY FIELD SURVEY.
- FUTURE LOTS ARE INDICATIVE ONLY AND ARE SUBJECT TO CHANGE AT THE DEVELOPER'S ABSOLUTE DISCRETION.



The dimensions and areas shown hereon are subject to field survey and also to the requirements of Council and any other authority which may have requirements under any relevant legislation.

Contour Interval 0.5 Metres.

See draft plan SP327444 for more information.

Refer to City of Ipswich Minor Alteration to Development Approval 2834/2019/MAPDA/B dated 3 August 2022 for full details.

Operation Works Approval TBD.

This note is an integral part of this plan.

DISCLOSURE PLAN

Description

PROPOSED LOT 189 CADENCE RIPLEY LAND AT BINNIES ROAD **RIPLEY**

LOT 905 ON SP327443

Scale in Metres 1:400 at A4

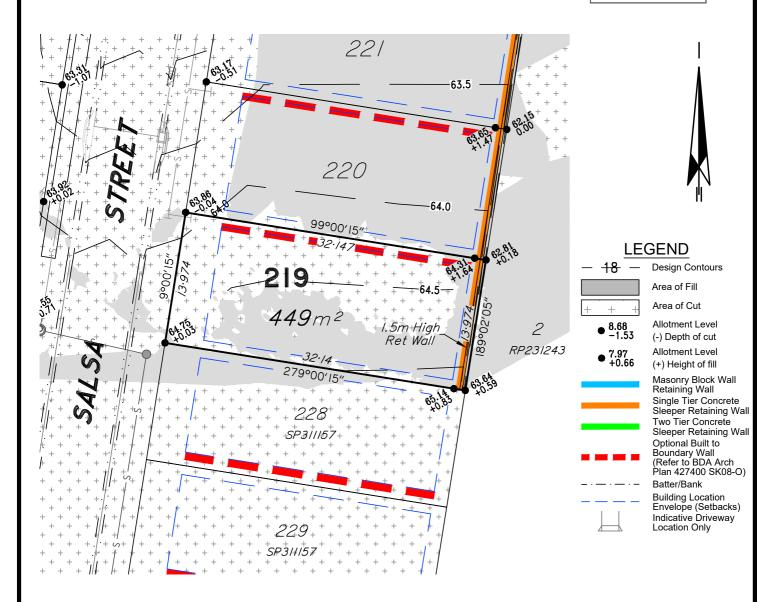
Norris Clarke & O'Brien Pty Ltd Licensed Surveyors Town Planners **Development Consultants**

Level 1 - Aldi Centre, 12 Bishop Street Level 1 - Aud Centre, 12 Bisnop Street Kelvin Grove QLD 4059 ph: 07 3012 0000 fax: 07 3012 0099 email: info@ncob.com.au ACN 056 870 770 ABN 15 056 870 770

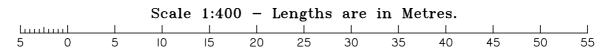
Digital File 10935DP—4A.DWG

AVJennings[®]





- ALLOTMENTS MAY HAVE BEEN TRIMMED, RESHAPED AND TOPSOIL RESPREAD. ANY EARTHWORKS OR FILL ASSOCIATED WITH THOSE WORKS IS NOT SHOWN AND HAS NOT BEEN SUBJECT TO ENGINEERING COMPACTION REQUIREMENTS. IT IS ANTICIPATED THE DEPTH OF SUCH WORKS WOULD NOT EXCEED 450mm, HOWEVER, ISOLATED AREAS GREATER THAN THAT DEPTH MAY OCCUR.
- IT IS THE PURCHASER'S RESPONSIBILITY TO ARRANGE THEIR OWN INDEPENDENT GEOTECHNICAL TESTING ON A FILLED OR ANY ALLOTMENT TO DETERMINE FOUNDATION REQUIREMENTS PRIOR TO CONSTRUCTION.
- IT IS THE PURCHASER'S RESPONSIBILITY TO OBTAIN THE ACCURATE LOCATION OF SERVICES FROM THE LOCAL AUTHORITY.
- THE DIMENSIONS AND AREAS SHOWN ON THIS PLAN ARE SUBJECT TO FINAL COUNCIL SEALING APPROVAL AND REGISTRATION IN THE DEPARTMENT OF RESOURCES.
- EARTHWORKS FILL ON THE SUBJECT ALLOTMENT WILL BE UNDERTAKEN AND COMPACTED IN ACCORDANCE WITH THE PROVISIONS OF AS3798-2007 TABLES 5.1 AND 8.1 UNDER LEVEL I SUPERVISION.
- ALL CIVIL SERVICES SHOWN ARE FOR INFORMATION PURPOSES ONLY AND ARE NOT REQUIRED UNDER THE PROVISIONS OF THE LAND SALES ACT. THE LOCATION OF SERVICES IS SUBJECT TO CHANGE WITHOUT NOTICE. IT IS THE PURCHASER'S RESPONSIBILITY TO CONFIRM THE LOCATION OF THE SERVICES BY FIELD SURVEY.
- FUTURE LOTS ARE INDICATIVE ONLY AND ARE SUBJECT TO CHANGE AT THE DEVELOPER'S ABSOLUTE DISCRETION.



The dimensions and areas shown hereon are subject to field survey and also to the requirements of Council and any other authority which may have requirements under any relevant legislation.

Contour Interval 0.5 Metres.

See draft plan SP327444 for more information.

Refer to City of Ipswich Minor Alteration to Development Approval 2834/2019/MAPDA/B dated 3 August 2022 for full details.

Operation Works Approval TBD.

This note is an integral part of this plan.

DISCLOSURE PLAN

Description

PROPOSED LOT 219 CADENCE RIPLEY LAND AT BINNIES ROAD **RIPLEY**

1:400 at A4

LOT 905 ON SP327443 Scale in Metres

Norris Clarke & O'Brien Pty Ltd

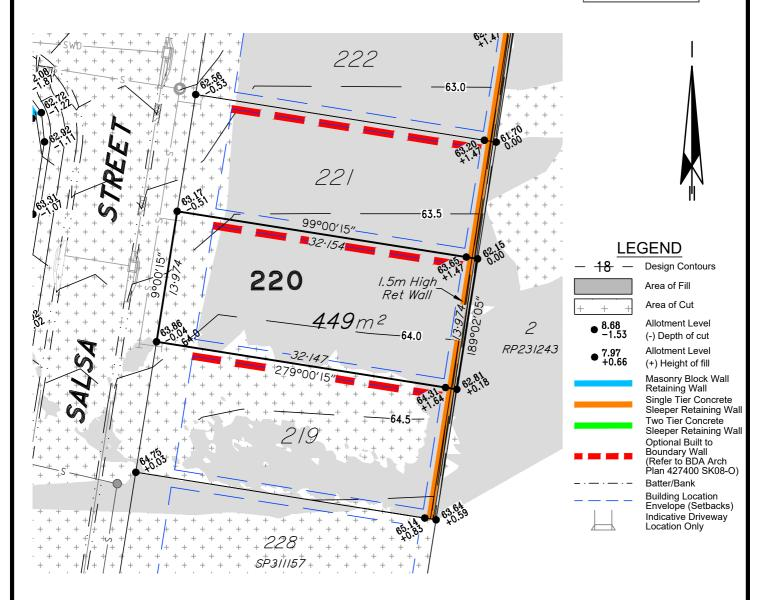
Licensed Surveyors Town Planners **Development Consultants**

Level 1 - Aldi Centre, 12 Bishop Street
Kelvin Grove QLD 4059
ph: 07 3012 0000 fax: 07 3012 0099
email: info@ncob.com.au
ACN 056 870 770 ABN 15 056 870 770


Digital File 10935DP—4A.DWG

AVJennings[®]





- ALLOTMENTS MAY HAVE BEEN TRIMMED, RESHAPED AND TOPSOIL RESPREAD. ANY EARTHWORKS OR FILL ASSOCIATED WITH THOSE WORKS IS NOT SHOWN AND HAS NOT BEEN SUBJECT TO ENGINEERING COMPACTION REQUIREMENTS. IT IS ANTICIPATED THE DEPTH OF SUCH WORKS WOULD NOT EXCEED 450mm, HOWEVER, ISOLATED AREAS GREATER THAN THAT DEPTH MAY OCCUR.
- IT IS THE PURCHASER'S RESPONSIBILITY TO ARRANGE THEIR OWN INDEPENDENT GEOTECHNICAL TESTING ON A FILLED OR ANY ALLOTMENT TO DETERMINE FOUNDATION REQUIREMENTS PRIOR TO CONSTRUCTION.
- IT IS THE PURCHASER'S RESPONSIBILITY TO OBTAIN THE ACCURATE LOCATION OF SERVICES FROM THE LOCAL AUTHORITY.
- THE DIMENSIONS AND AREAS SHOWN ON THIS PLAN ARE SUBJECT TO FINAL COUNCIL SEALING APPROVAL AND REGISTRATION IN THE DEPARTMENT OF RESOURCES.
- EARTHWORKS FILL ON THE SUBJECT ALLOTMENT WILL BE UNDERTAKEN AND COMPACTED IN ACCORDANCE WITH THE PROVISIONS OF AS3798-2007 TABLES 5.1 AND 8.1 UNDER
- ALL CIVIL SERVICES SHOWN ARE FOR INFORMATION PURPOSES ONLY AND ARE NOT REQUIRED UNDER THE PROVISIONS OF THE LAND SALES ACT. THE LOCATION OF SERVICES IS SUBJECT TO CHANGE WITHOUT NOTICE. IT IS THE PURCHASER'S RESPONSIBILITY TO CONFIRM THE LOCATION OF THE SERVICES BY FIELD SURVEY.
- FUTURE LOTS ARE INDICATIVE ONLY AND ARE SUBJECT TO CHANGE AT THE DEVELOPER'S ABSOLUTE DISCRETION.



The dimensions and areas shown hereon are subject to field survey and also to the requirements of Council and any other authority which may have requirements under any relevant legislation.

Contour Interval 0.5 Metres.

See draft plan SP327444 for more information.

Refer to City of Ipswich Minor Alteration to Development Approval 2834/2019/MAPDA/B dated 3 August 2022 for full details.

Operation Works Approval TBD.

This note is an integral part of this plan.

DISCLOSURE PLAN

Description

PROPOSED LOT 220 CADENCE RIPLEY LAND AT BINNIES ROAD **RIPLEY**

LOT 905 ON SP327443

Scale in Metres 1:400 at A4

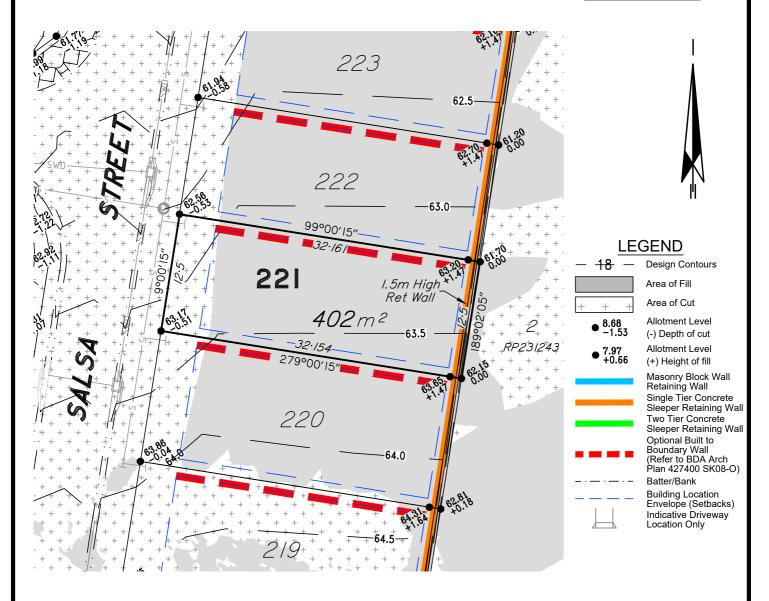
Norris Clarke & O'Brien Pty Ltd Licensed Surveyors Town Planners Development Consultants

Level 1 - Aldi Centre, 12 Bishop Street Level 1 - Aud Centre, 12 Bisnop Street Kelvin Grove QLD 4059 ph: 07 3012 0000 fax: 07 3012 0099 email: info@ncob.com.au ACN 056 870 770 ABN 15 056 870 770

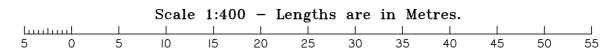
Digital File 10935DP—4A.DWG

AVJennings[®]





- ALLOTMENTS MAY HAVE BEEN TRIMMED, RESHAPED AND TOPSOIL RESPREAD. ANY EARTHWORKS OR FILL ASSOCIATED WITH THOSE WORKS IS NOT SHOWN AND HAS NOT BEEN SUBJECT TO ENGINEERING COMPACTION REQUIREMENTS. IT IS ANTICIPATED THE DEPTH OF SUCH WORKS WOULD NOT EXCEED 450mm, HOWEVER, ISOLATED AREAS GREATER THAN THAT DEPTH MAY OCCUR.
- IT IS THE PURCHASER'S RESPONSIBILITY TO ARRANGE THEIR OWN INDEPENDENT GEOTECHNICAL TESTING ON A FILLED OR ANY ALLOTMENT TO DETERMINE FOUNDATION REQUIREMENTS PRIOR TO CONSTRUCTION.
- IT IS THE PURCHASER'S RESPONSIBILITY TO OBTAIN THE ACCURATE LOCATION OF SERVICES FROM THE LOCAL AUTHORITY.
- THE DIMENSIONS AND AREAS SHOWN ON THIS PLAN ARE SUBJECT TO FINAL COUNCIL SEALING APPROVAL AND REGISTRATION IN THE DEPARTMENT OF RESOURCES.
- EARTHWORKS FILL ON THE SUBJECT ALLOTMENT WILL BE UNDERTAKEN AND COMPACTED IN ACCORDANCE WITH THE PROVISIONS OF AS3798-2007 TABLES 5.1 AND 8.1 UNDER
- ALL CIVIL SERVICES SHOWN ARE FOR INFORMATION PURPOSES ONLY AND ARE NOT REQUIRED UNDER THE PROVISIONS OF THE LAND SALES ACT. THE LOCATION OF SERVICES IS SUBJECT TO CHANGE WITHOUT NOTICE. IT IS THE PURCHASER'S RESPONSIBILITY TO CONFIRM THE LOCATION OF THE SERVICES BY FIELD SURVEY.
- FUTURE LOTS ARE INDICATIVE ONLY AND ARE SUBJECT TO CHANGE AT THE DEVELOPER'S ABSOLUTE DISCRETION.



The dimensions and areas shown hereon are subject to field survey and also to the requirements of Council and any other authority which may have requirements under any relevant legislation.

Contour Interval 0.5 Metres.

See draft plan SP327444 for more information.

Refer to City of Ipswich Minor Alteration to Development Approval 2834/2019/MAPDA/B dated 3 August 2022 for full details.

Operation Works Approval TBD.

This note is an integral part of this plan.

DISCLOSURE PLAN

Description

PROPOSED LOT 221 CADENCE RIPLEY LAND AT BINNIES ROAD **RIPLEY**

1:400 at A4

LOT 905 ON SP327443 Scale in Metres

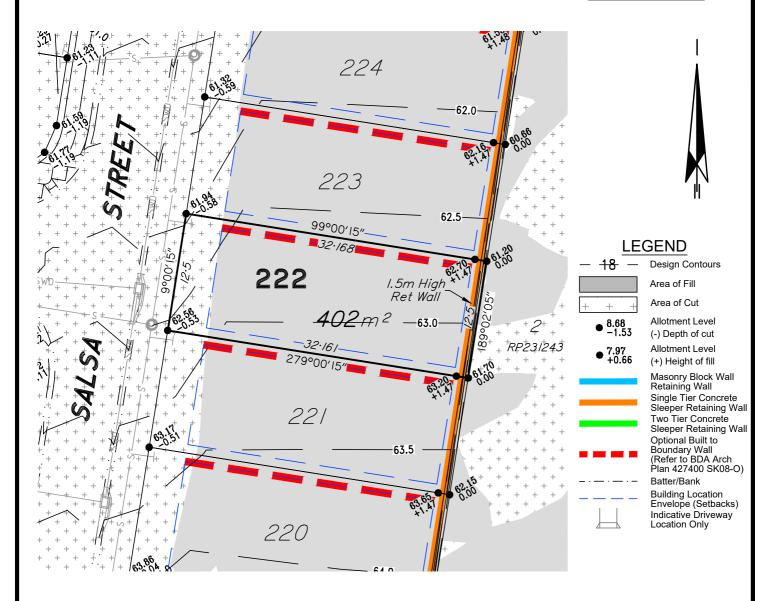
Norris Clarke & O'Brien Pty Ltd Licensed Surveyors Town Planners **Development Consultants**

Level 1 - Aldi Centre, 12 Bishop Street Level 1 - Aud Centre, 12 Bisnop Street Kelvin Grove QLD 4059 ph: 07 3012 0000 fax: 07 3012 0099 email: info@ncob.com.au ACN 056 870 770 ABN 15 056 870 770


Digital File 10935DP—4A.DWG

AVJennings[®]





- ALLOTMENTS MAY HAVE BEEN TRIMMED, RESHAPED AND TOPSOIL RESPREAD. ANY EARTHWORKS OR FILL ASSOCIATED WITH THOSE WORKS IS NOT SHOWN AND HAS NOT BEEN SUBJECT TO ENGINEERING COMPACTION REQUIREMENTS. IT IS ANTICIPATED THE DEPTH OF SUCH WORKS WOULD NOT EXCEED 450mm, HOWEVER, ISOLATED AREAS GREATER THAN THAT DEPTH MAY OCCUR.
- IT IS THE PURCHASER'S RESPONSIBILITY TO ARRANGE THEIR OWN INDEPENDENT GEOTECHNICAL TESTING ON A FILLED OR ANY ALLOTMENT TO DETERMINE FOUNDATION REQUIREMENTS PRIOR TO CONSTRUCTION.
- IT IS THE PURCHASER'S RESPONSIBILITY TO OBTAIN THE ACCURATE LOCATION OF SERVICES FROM THE LOCAL AUTHORITY.
- THE DIMENSIONS AND AREAS SHOWN ON THIS PLAN ARE SUBJECT TO FINAL COUNCIL SEALING APPROVAL AND REGISTRATION IN THE DEPARTMENT OF RESOURCES.
- EARTHWORKS FILL ON THE SUBJECT ALLOTMENT WILL BE UNDERTAKEN AND COMPACTED IN ACCORDANCE WITH THE PROVISIONS OF AS3798-2007 TABLES 5.1 AND 8.1 UNDER
- ALL CIVIL SERVICES SHOWN ARE FOR INFORMATION PURPOSES ONLY AND ARE NOT REQUIRED UNDER THE PROVISIONS OF THE LAND SALES ACT. THE LOCATION OF SERVICES IS SUBJECT TO CHANGE WITHOUT NOTICE. IT IS THE PURCHASER'S RESPONSIBILITY TO CONFIRM THE LOCATION OF THE SERVICES BY FIELD SURVEY.
- FUTURE LOTS ARE INDICATIVE ONLY AND ARE SUBJECT TO CHANGE AT THE DEVELOPER'S ABSOLUTE DISCRETION.



The dimensions and areas shown hereon are subject to field survey and also to the requirements of Council and any other authority which may have requirements under any relevant legislation.

Contour Interval 0.5 Metres.

See draft plan SP327444 for more information.

Refer to City of Ipswich Minor Alteration to Development Approval 2834/2019/MAPDA/B dated 3 August 2022 for full details.

Operation Works Approval TBD.

This note is an integral part of this plan.

DISCLOSURE PLAN

Description

PROPOSED LOT 222 CADENCE RIPLEY LAND AT BINNIES ROAD **RIPLEY**

1:400 at A4

LOT 905 ON SP327443 Scale in Metres

Norris Clarke & O'Brien Pty Ltd

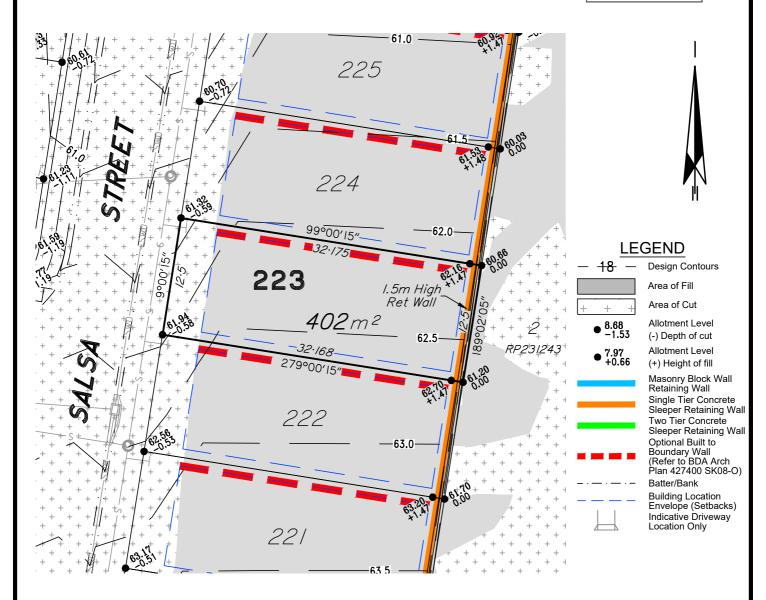
Licensed Surveyors Town Planners **Development Consultants**

Level 1 - Aldi Centre, 12 Bishop Street
Kelvin Grove QLD 4059
ph: 07 3012 0000 fax: 07 3012 0099
email: info@ncob.com.au
ACN 056 870 770 ABN 15 056 870 770


Digital File 10935DP—4A.DWG

AVJennings[®]





- ALLOTMENTS MAY HAVE BEEN TRIMMED, RESHAPED AND TOPSOIL RESPREAD. ANY EARTHWORKS OR FILL ASSOCIATED WITH THOSE WORKS IS NOT SHOWN AND HAS NOT BEEN SUBJECT TO ENGINEERING COMPACTION REQUIREMENTS. IT IS ANTICIPATED THE DEPTH OF SUCH WORKS WOULD NOT EXCEED 450mm, HOWEVER, ISOLATED AREAS GREATER THAN THAT DEPTH MAY OCCUR.
- IT IS THE PURCHASER'S RESPONSIBILITY TO ARRANGE THEIR OWN INDEPENDENT GEOTECHNICAL TESTING ON A FILLED OR ANY ALLOTMENT TO DETERMINE FOUNDATION REQUIREMENTS PRIOR TO CONSTRUCTION.
- IT IS THE PURCHASER'S RESPONSIBILITY TO OBTAIN THE ACCURATE LOCATION OF SERVICES FROM THE LOCAL AUTHORITY.
- THE DIMENSIONS AND AREAS SHOWN ON THIS PLAN ARE SUBJECT TO FINAL COUNCIL SEALING APPROVAL AND REGISTRATION IN THE DEPARTMENT OF RESOURCES.
- EARTHWORKS FILL ON THE SUBJECT ALLOTMENT WILL BE UNDERTAKEN AND COMPACTED IN ACCORDANCE WITH THE PROVISIONS OF AS3798-2007 TABLES 5.1 AND 8.1 UNDER
- ALL CIVIL SERVICES SHOWN ARE FOR INFORMATION PURPOSES ONLY AND ARE NOT REQUIRED UNDER THE PROVISIONS OF THE LAND SALES ACT. THE LOCATION OF SERVICES IS SUBJECT TO CHANGE WITHOUT NOTICE. IT IS THE PURCHASER'S RESPONSIBILITY TO CONFIRM THE LOCATION OF THE SERVICES BY FIELD SURVEY.
- FUTURE LOTS ARE INDICATIVE ONLY AND ARE SUBJECT TO CHANGE AT THE DEVELOPER'S ABSOLUTE DISCRETION.



The dimensions and areas shown hereon are subject to field survey and also to the requirements of Council and any other authority which may have requirements under any relevant legislation.

Contour Interval 0.5 Metres.

See draft plan SP327444 for more information.

Refer to City of Ipswich Minor Alteration to Development Approval 2834/2019/MAPDA/B dated 3 August 2022 for full details.

Operation Works Approval TBD.

This note is an integral part of this plan.

DISCLOSURE PLAN

Description

PROPOSED LOT 223 CADENCE RIPLEY LAND AT BINNIES ROAD **RIPLEY**

1:400 at A4

LOT 905 ON SP327443 Scale in Metres

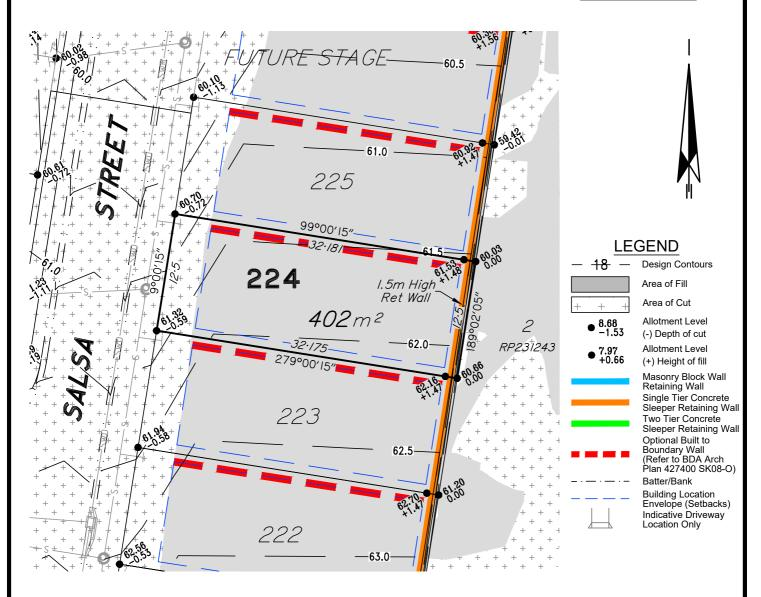
Norris Clarke & O'Brien Pty Ltd Licensed Surveyors Town Planners **Development Consultants**

Level 1 - Aldi Centre, 12 Bishop Street Level 1 - Aud Centre, 12 Bisnop Street Kelvin Grove QLD 4059 ph: 07 3012 0000 fax: 07 3012 0099 email: info@ncob.com.au ACN 056 870 770 ABN 15 056 870 770

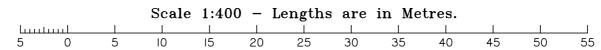
Digital File 10935DP—4A.DWG

AVJennings[®]





- ALLOTMENTS MAY HAVE BEEN TRIMMED, RESHAPED AND TOPSOIL RESPREAD. ANY EARTHWORKS OR FILL ASSOCIATED WITH THOSE WORKS IS NOT SHOWN AND HAS NOT BEEN SUBJECT TO ENGINEERING COMPACTION REQUIREMENTS. IT IS ANTICIPATED THE DEPTH OF SUCH WORKS WOULD NOT EXCEED 450mm, HOWEVER, ISOLATED AREAS GREATER THAN THAT DEPTH MAY OCCUR.
- IT IS THE PURCHASER'S RESPONSIBILITY TO ARRANGE THEIR OWN INDEPENDENT GEOTECHNICAL TESTING ON A FILLED OR ANY ALLOTMENT TO DETERMINE FOUNDATION REQUIREMENTS PRIOR TO CONSTRUCTION.
- IT IS THE PURCHASER'S RESPONSIBILITY TO OBTAIN THE ACCURATE LOCATION OF SERVICES FROM THE LOCAL AUTHORITY.
- THE DIMENSIONS AND AREAS SHOWN ON THIS PLAN ARE SUBJECT TO FINAL COUNCIL SEALING APPROVAL AND REGISTRATION IN THE DEPARTMENT OF RESOURCES.
- EARTHWORKS FILL ON THE SUBJECT ALLOTMENT WILL BE UNDERTAKEN AND COMPACTED IN ACCORDANCE WITH THE PROVISIONS OF AS3798-2007 TABLES 5.1 AND 8.1 UNDER
- ALL CIVIL SERVICES SHOWN ARE FOR INFORMATION PURPOSES ONLY AND ARE NOT REQUIRED UNDER THE PROVISIONS OF THE LAND SALES ACT. THE LOCATION OF SERVICES IS SUBJECT TO CHANGE WITHOUT NOTICE. IT IS THE PURCHASER'S RESPONSIBILITY TO CONFIRM THE LOCATION OF THE SERVICES BY FIELD SURVEY.
- FUTURE LOTS ARE INDICATIVE ONLY AND ARE SUBJECT TO CHANGE AT THE DEVELOPER'S ABSOLUTE DISCRETION.



The dimensions and areas shown hereon are subject to field survey and also to the requirements of Council and any other authority which may have requirements under any relevant legislation.

Contour Interval 0.5 Metres.

See draft plan SP327444 for more information.

Refer to City of Ipswich Minor Alteration to Development Approval 2834/2019/MAPDA/B dated 3 August 2022 for full details.

Operation Works Approval TBD.

This note is an integral part of this plan.

DISCLOSURE PLAN

Description

PROPOSED LOT 224 CADENCE RIPLEY LAND AT BINNIES ROAD **RIPLEY**

1:400 at A4

LOT 905 ON SP327443 Scale in Metres

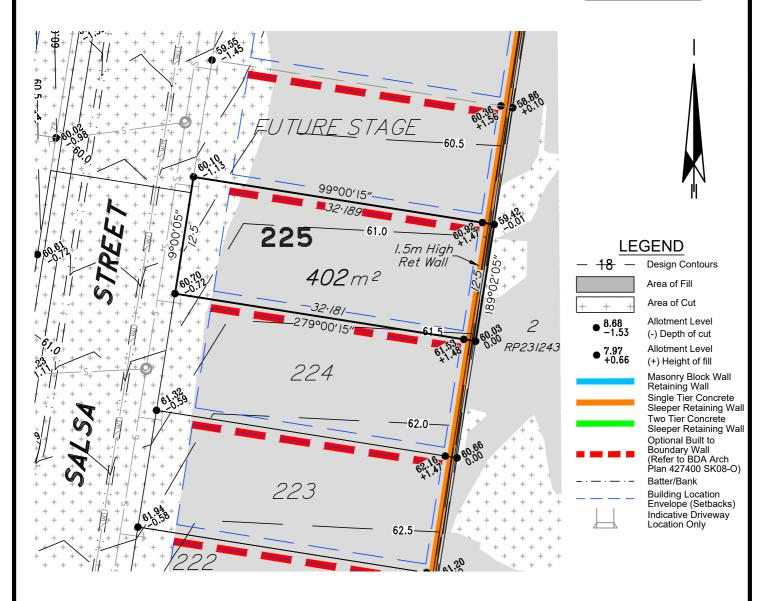
Norris Clarke & O'Brien Pty Ltd Licensed Surveyors Town Planners Development Consultants

Level 1 - Aldi Centre, 12 Bishop Street Level 1 - Aud Centre, 12 Bisnop Street Kelvin Grove QLD 4059 ph: 07 3012 0000 fax: 07 3012 0099 email: info@ncob.com.au ACN 056 870 770 ABN 15 056 870 770


Digital File 10935DP—4A.DWG

AVJennings[®]





- ALLOTMENTS MAY HAVE BEEN TRIMMED, RESHAPED AND TOPSOIL RESPREAD. ANY EARTHWORKS OR FILL ASSOCIATED WITH THOSE WORKS IS NOT SHOWN AND HAS NOT BEEN SUBJECT TO ENGINEERING COMPACTION REQUIREMENTS. IT IS ANTICIPATED THE DEPTH OF SUCH WORKS WOULD NOT EXCEED 450mm, HOWEVER, ISOLATED AREAS GREATER THAN THAT DEPTH MAY OCCUR.
- IT IS THE PURCHASER'S RESPONSIBILITY TO ARRANGE THEIR OWN INDEPENDENT GEOTECHNICAL TESTING ON A FILLED OR ANY ALLOTMENT TO DETERMINE FOUNDATION REQUIREMENTS PRIOR TO CONSTRUCTION.
- IT IS THE PURCHASER'S RESPONSIBILITY TO OBTAIN THE ACCURATE LOCATION OF SERVICES FROM THE LOCAL AUTHORITY.
- THE DIMENSIONS AND AREAS SHOWN ON THIS PLAN ARE SUBJECT TO FINAL COUNCIL SEALING APPROVAL AND REGISTRATION IN THE DEPARTMENT OF RESOURCES.
- EARTHWORKS FILL ON THE SUBJECT ALLOTMENT WILL BE UNDERTAKEN AND COMPACTED IN ACCORDANCE WITH THE PROVISIONS OF AS3798-2007 TABLES 5.1 AND 8.1 UNDER
- ALL CIVIL SERVICES SHOWN ARE FOR INFORMATION PURPOSES ONLY AND ARE NOT REQUIRED UNDER THE PROVISIONS OF THE LAND SALES ACT. THE LOCATION OF SERVICES IS SUBJECT TO CHANGE WITHOUT NOTICE. IT IS THE PURCHASER'S RESPONSIBILITY TO CONFIRM THE LOCATION OF THE SERVICES BY FIELD SURVEY.
- FUTURE LOTS ARE INDICATIVE ONLY AND ARE SUBJECT TO CHANGE AT THE DEVELOPER'S ABSOLUTE DISCRETION.



The dimensions and areas shown hereon are subject to field survey and also to the requirements of Council and any other authority which may have requirements under any relevant legislation.

Contour Interval 0.5 Metres.

See draft plan SP327444 for more information.

Refer to City of Ipswich Minor Alteration to Development Approval 2834/2019/MAPDA/B dated 3 August 2022 for full details.

Operation Works Approval TBD.

This note is an integral part of this plan.

DISCLOSURE PLAN

Description

PROPOSED LOT 225 CADENCE RIPLEY LAND AT BINNIES ROAD **RIPLEY** LOT 905 ON SP327443

Scale in Metres 1:400 at A4

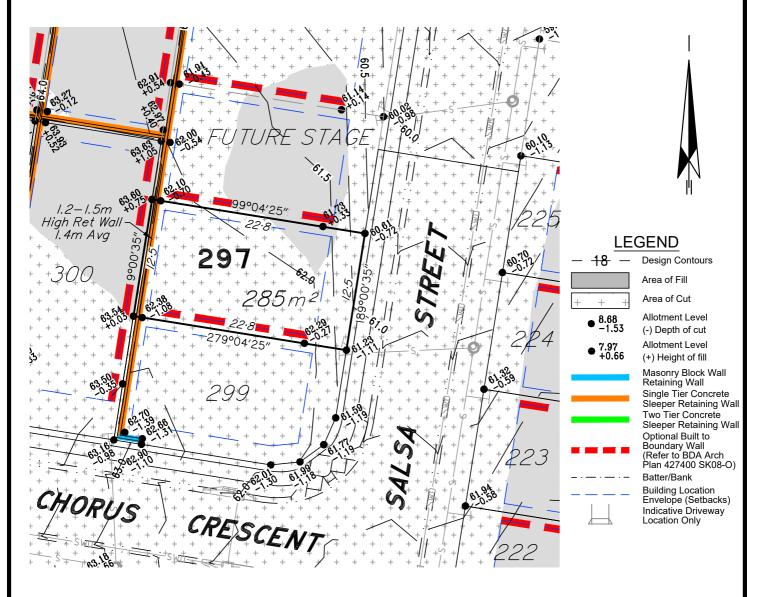
Norris Clarke & O'Brien Pty Ltd Licensed Surveyors Town Planners **Development Consultants**

Level 1 - Aldi Centre, 12 Bishop Street Level 1 - Aud Centre, 12 Bisnop Street Kelvin Grove QLD 4059 ph: 07 3012 0000 fax: 07 3012 0099 email: info@ncob.com.au ACN 056 870 770 ABN 15 056 870 770

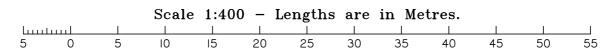
Digital File 10935DP—4A.DWG

AVJennings[®]





- ALLOTMENTS MAY HAVE BEEN TRIMMED, RESHAPED AND TOPSOIL RESPREAD. ANY EARTHWORKS OR FILL ASSOCIATED WITH THOSE WORKS IS NOT SHOWN AND HAS NOT BEEN SUBJECT TO ENGINEERING COMPACTION REQUIREMENTS. IT IS ANTICIPATED THE DEPTH OF SUCH WORKS WOULD NOT EXCEED 450mm, HOWEVER, ISOLATED AREAS GREATER THAN THAT DEPTH MAY OCCUR.
- IT IS THE PURCHASER'S RESPONSIBILITY TO ARRANGE THEIR OWN INDEPENDENT GEOTECHNICAL TESTING ON A FILLED OR ANY ALLOTMENT TO DETERMINE FOUNDATION REQUIREMENTS PRIOR TO CONSTRUCTION.
- IT IS THE PURCHASER'S RESPONSIBILITY TO OBTAIN THE ACCURATE LOCATION OF SERVICES FROM THE LOCAL AUTHORITY.
- THE DIMENSIONS AND AREAS SHOWN ON THIS PLAN ARE SUBJECT TO FINAL COUNCIL SEALING APPROVAL AND REGISTRATION IN THE DEPARTMENT OF RESOURCES.
- EARTHWORKS FILL ON THE SUBJECT ALLOTMENT WILL BE UNDERTAKEN AND COMPACTED IN ACCORDANCE WITH THE PROVISIONS OF AS3798-2007 TABLES 5.1 AND 8.1 UNDER
- ALL CIVIL SERVICES SHOWN ARE FOR INFORMATION PURPOSES ONLY AND ARE NOT REQUIRED UNDER THE PROVISIONS OF THE LAND SALES ACT. THE LOCATION OF SERVICES IS SUBJECT TO CHANGE WITHOUT NOTICE. IT IS THE PURCHASER'S RESPONSIBILITY TO CONFIRM THE LOCATION OF THE SERVICES BY FIELD SURVEY.
- FUTURE LOTS ARE INDICATIVE ONLY AND ARE SUBJECT TO CHANGE AT THE DEVELOPER'S ABSOLUTE DISCRETION.



The dimensions and areas shown hereon are subject to field survey and also to the requirements of Council and any other authority which may have requirements under any relevant legislation.

Contour Interval 0.5 Metres.

See draft plan SP327444 for more information.

Refer to City of Ipswich Minor Alteration to Development Approval 2834/2019/MAPDA/B dated 3 August 2022 for full details.

Operation Works Approval TBD.

This note is an integral part of this plan.

DISCLOSURE PLAN

Description

PROPOSED LOT 297 CADENCE RIPLEY LAND AT BINNIES ROAD **RIPLEY** LOT 905 ON SP327443

Scale in Metres 1:400 at A4

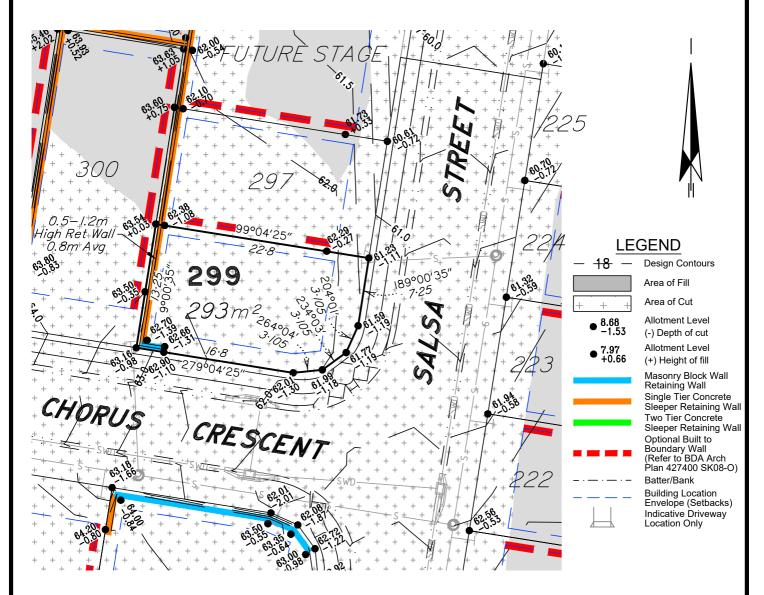
Norris Clarke & O'Brien Pty Ltd Licensed Surveyors Town Planners **Development Consultants**

Level 1 - Aldi Centre, 12 Bishop Street Level 1 - Aidl centre, 12 Bisnop Street Kelvin Grove QLD 4059 ph: 07 3012 0000 fax: 07 3012 0099 email: info@ncob.com.au ACN 056 870 770 ABN 15 056 870 770

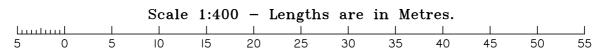
Digital File 10935DP—4A.DWG

AVJennings[®]





- ALLOTMENTS MAY HAVE BEEN TRIMMED, RESHAPED AND TOPSOIL RESPREAD. ANY EARTHWORKS OR FILL ASSOCIATED WITH THOSE WORKS IS NOT SHOWN AND HAS NOT BEEN SUBJECT TO ENGINEERING COMPACTION REQUIREMENTS. IT IS ANTICIPATED THE DEPTH OF SUCH WORKS WOULD NOT EXCEED 450mm, HOWEVER, ISOLATED AREAS GREATER THAN THAT DEPTH MAY OCCUR.
- IT IS THE PURCHASER'S RESPONSIBILITY TO ARRANGE THEIR OWN INDEPENDENT GEOTECHNICAL TESTING ON A FILLED OR ANY ALLOTMENT TO DETERMINE FOUNDATION REQUIREMENTS PRIOR TO CONSTRUCTION.
- IT IS THE PURCHASER'S RESPONSIBILITY TO OBTAIN THE ACCURATE LOCATION OF SERVICES FROM THE LOCAL AUTHORITY.
- THE DIMENSIONS AND AREAS SHOWN ON THIS PLAN ARE SUBJECT TO FINAL COUNCIL SEALING APPROVAL AND REGISTRATION IN THE DEPARTMENT OF RESOURCES.
- EARTHWORKS FILL ON THE SUBJECT ALLOTMENT WILL BE UNDERTAKEN AND COMPACTED IN ACCORDANCE WITH THE PROVISIONS OF AS3798-2007 TABLES 5.1 AND 8.1 UNDER
- ALL CIVIL SERVICES SHOWN ARE FOR INFORMATION PURPOSES ONLY AND ARE NOT REQUIRED UNDER THE PROVISIONS OF THE LAND SALES ACT. THE LOCATION OF SERVICES IS SUBJECT TO CHANGE WITHOUT NOTICE. IT IS THE PURCHASER'S RESPONSIBILITY TO CONFIRM THE LOCATION OF THE SERVICES BY FIELD SURVEY.
- FUTURE LOTS ARE INDICATIVE ONLY AND ARE SUBJECT TO CHANGE AT THE DEVELOPER'S ABSOLUTE DISCRETION.



The dimensions and areas shown hereon are subject to field survey and also to the requirements of Council and any other authority which may have requirements under any relevant legislation.

Contour Interval 0.5 Metres.

See draft plan SP327444 for more information.

Refer to City of Ipswich Minor Alteration to Development Approval 2834/2019/MAPDA/B dated 3 August 2022 for full details.

Operation Works Approval TBD.

This note is an integral part of this plan.

DISCLOSURE PLAN

Description

PROPOSED LOT 299 CADENCE RIPLEY LAND AT BINNIES ROAD **RIPLEY**

1:400 at A4

LOT 905 ON SP327443 Scale in Metres

Norris Clarke & O'Brien Pty Ltd

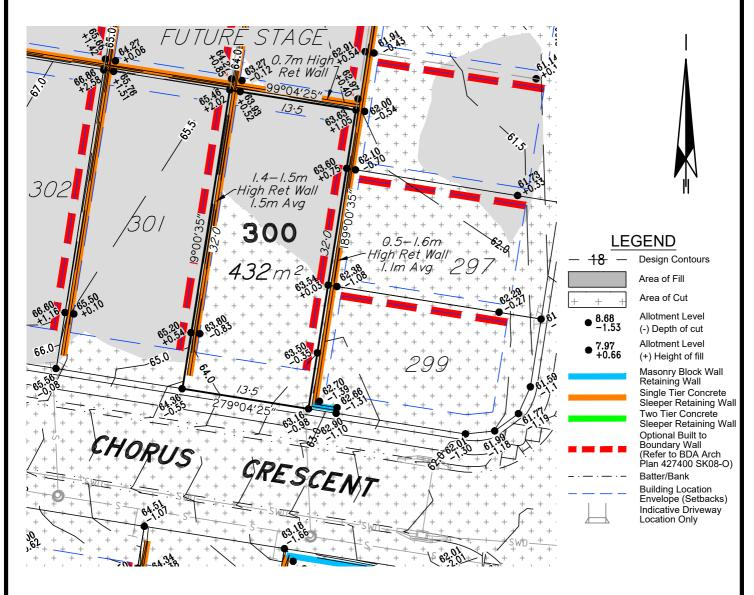
Licensed Surveyors Town Planners Development Consultants

Level 1 - Aldi Centre, 12 Bishop Street Level 1 - Aidl centre, 12 Bisnop Street Kelvin Grove QLD 4059 ph: 07 3012 0000 fax: 07 3012 0099 email: info@ncob.com.au ACN 056 870 770 ABN 15 056 870 770

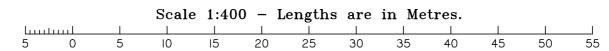
Digital File 10935DP—4A.DWG

AVJennings[®]





- ALLOTMENTS MAY HAVE BEEN TRIMMED, RESHAPED AND TOPSOIL RESPREAD. ANY EARTHWORKS OR FILL ASSOCIATED WITH THOSE WORKS IS NOT SHOWN AND HAS NOT BEEN SUBJECT TO ENGINEERING COMPACTION REQUIREMENTS. IT IS ANTICIPATED THE DEPTH OF SUCH WORKS WOULD NOT EXCEED 450mm, HOWEVER, ISOLATED AREAS GREATER THAN THAT DEPTH MAY OCCUR.
- IT IS THE PURCHASER'S RESPONSIBILITY TO ARRANGE THEIR OWN INDEPENDENT GEOTECHNICAL TESTING ON A FILLED OR ANY ALLOTMENT TO DETERMINE FOUNDATION REQUIREMENTS PRIOR TO CONSTRUCTION.
- IT IS THE PURCHASER'S RESPONSIBILITY TO OBTAIN THE ACCURATE LOCATION OF SERVICES FROM THE LOCAL AUTHORITY.
- THE DIMENSIONS AND AREAS SHOWN ON THIS PLAN ARE SUBJECT TO FINAL COUNCIL SEALING APPROVAL AND REGISTRATION IN THE DEPARTMENT OF RESOURCES.
- EARTHWORKS FILL ON THE SUBJECT ALLOTMENT WILL BE UNDERTAKEN AND COMPACTED IN ACCORDANCE WITH THE PROVISIONS OF AS3798-2007 TABLES 5.1 AND 8.1 UNDER
- ALL CIVIL SERVICES SHOWN ARE FOR INFORMATION PURPOSES ONLY AND ARE NOT REQUIRED UNDER THE PROVISIONS OF THE LAND SALES ACT. THE LOCATION OF SERVICES IS SUBJECT TO CHANGE WITHOUT NOTICE. IT IS THE PURCHASER'S RESPONSIBILITY TO CONFIRM THE LOCATION OF THE SERVICES BY FIELD SURVEY.
- FUTURE LOTS ARE INDICATIVE ONLY AND ARE SUBJECT TO CHANGE AT THE DEVELOPER'S ABSOLUTE DISCRETION.



The dimensions and areas shown hereon are subject to field survey and also to the requirements of Council and any other authority which may have requirements under any relevant legislation.

Contour Interval 0.5 Metres.

See draft plan SP327444 for more information.

Refer to City of Ipswich Minor Alteration to Development Approval 2834/2019/MAPDA/B dated 3 August 2022 for full details.

Operation Works Approval TBD.

This note is an integral part of this plan.

DISCLOSURE PLAN

Description

PROPOSED LOT 300 'CADENCE RIPLEY' LAND AT BINNIES ROAD **RIPLEY** LOT 905 ON SP327443

Scale in Metres 1:400 at A4

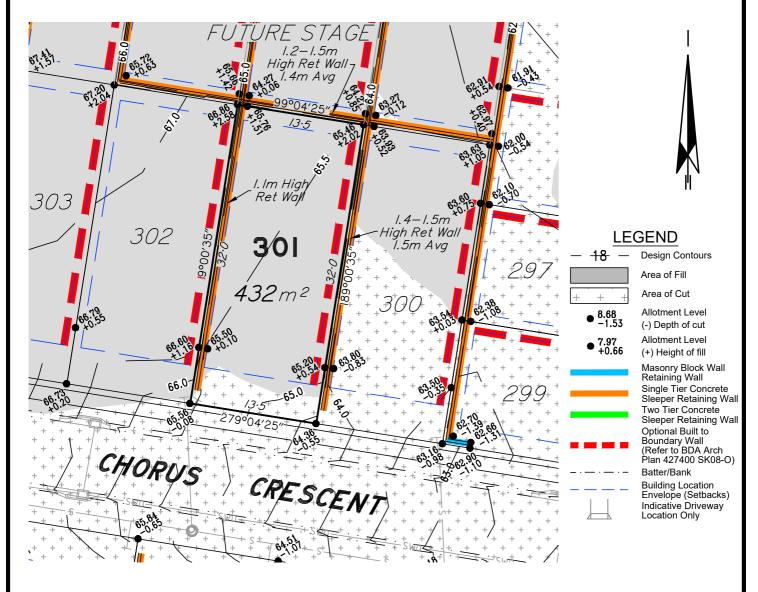
Norris Clarke & O'Brien Pty Ltd Licensed Surveyors Town Planners Development Consultants

Level 1 - Aldi Centre, 12 Bishop Street Level 1 - Aud Centre, 12 Bisnop Street Kelvin Grove QLD 4059 ph: 07 3012 0000 fax: 07 3012 0099 email: info@ncob.com.au ACN 056 870 770 ABN 15 056 870 770


Digital File 10935DP—4A.DWG

AVJennings[®]





- ALLOTMENTS MAY HAVE BEEN TRIMMED, RESHAPED AND TOPSOIL RESPREAD. ANY EARTHWORKS OR FILL ASSOCIATED WITH THOSE WORKS IS NOT SHOWN AND HAS NOT BEEN SUBJECT TO ENGINEERING COMPACTION REQUIREMENTS. IT IS ANTICIPATED THE DEPTH OF SUCH WORKS WOULD NOT EXCEED 450mm, HOWEVER, ISOLATED AREAS GREATER THAN THAT DEPTH MAY OCCUR.
- IT IS THE PURCHASER'S RESPONSIBILITY TO ARRANGE THEIR OWN INDEPENDENT GEOTECHNICAL TESTING ON A FILLED OR ANY ALLOTMENT TO DETERMINE FOUNDATION REQUIREMENTS PRIOR TO CONSTRUCTION.
- IT IS THE PURCHASER'S RESPONSIBILITY TO OBTAIN THE ACCURATE LOCATION OF SERVICES FROM THE LOCAL AUTHORITY.
- THE DIMENSIONS AND AREAS SHOWN ON THIS PLAN ARE SUBJECT TO FINAL COUNCIL SEALING APPROVAL AND REGISTRATION IN THE DEPARTMENT OF RESOURCES.
- EARTHWORKS FILL ON THE SUBJECT ALLOTMENT WILL BE UNDERTAKEN AND COMPACTED IN ACCORDANCE WITH THE PROVISIONS OF AS3798-2007 TABLES 5.1 AND 8.1 UNDER
- ALL CIVIL SERVICES SHOWN ARE FOR INFORMATION PURPOSES ONLY AND ARE NOT REQUIRED UNDER THE PROVISIONS OF THE LAND SALES ACT. THE LOCATION OF SERVICES IS SUBJECT TO CHANGE WITHOUT NOTICE. IT IS THE PURCHASER'S RESPONSIBILITY TO CONFIRM THE LOCATION OF THE SERVICES BY FIELD SURVEY.
- FUTURE LOTS ARE INDICATIVE ONLY AND ARE SUBJECT TO CHANGE AT THE DEVELOPER'S ABSOLUTE DISCRETION.



The dimensions and areas shown hereon are subject to field survey and also to the requirements of Council and any other authority which may have requirements under any relevant legislation.

Contour Interval 0.5 Metres.

See draft plan SP327444 for more information.

Refer to City of Ipswich Minor Alteration to Development Approval 2834/2019/MAPDA/B dated 3 August 2022 for full details.

Operation Works Approval TBD.

This note is an integral part of this plan.

DISCLOSURE PLAN

Description

PROPOSED LOT 301 CADENCE RIPLEY LAND AT BINNIES ROAD **RIPLEY** LOT 905 ON SP327443

Scale in Metres 1:400 at A4

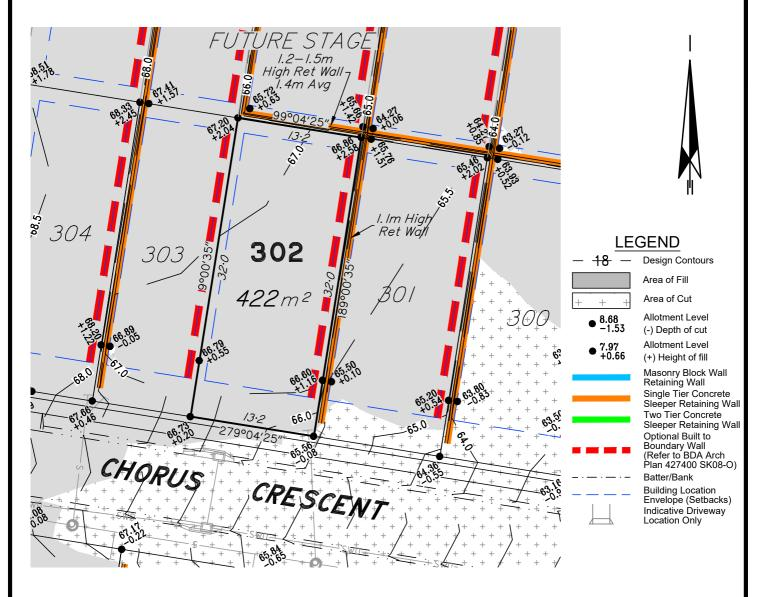
Norris Clarke & O'Brien Pty Ltd Licensed Surveyors Town Planners Development Consultants

Level 1 - Aldi Centre, 12 Bishop Street Level 1 - Aud Centre, 12 Bisnop Street Kelvin Grove QLD 4059 ph: 07 3012 0000 fax: 07 3012 0099 email: info@ncob.com.au ACN 056 870 770 ABN 15 056 870 770

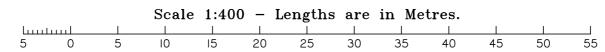
Digital File 10935DP—4A.DWG

AVJennings[®]





- ALLOTMENTS MAY HAVE BEEN TRIMMED, RESHAPED AND TOPSOIL RESPREAD. ANY EARTHWORKS OR FILL ASSOCIATED WITH THOSE WORKS IS NOT SHOWN AND HAS NOT BEEN SUBJECT TO ENGINEERING COMPACTION REQUIREMENTS. IT IS ANTICIPATED THE DEPTH OF SUCH WORKS WOULD NOT EXCEED 450mm, HOWEVER, ISOLATED AREAS GREATER THAN THAT DEPTH MAY OCCUR.
- IT IS THE PURCHASER'S RESPONSIBILITY TO ARRANGE THEIR OWN INDEPENDENT GEOTECHNICAL TESTING ON A FILLED OR ANY ALLOTMENT TO DETERMINE FOUNDATION REQUIREMENTS PRIOR TO CONSTRUCTION.
- IT IS THE PURCHASER'S RESPONSIBILITY TO OBTAIN THE ACCURATE LOCATION OF SERVICES FROM THE LOCAL AUTHORITY.
- THE DIMENSIONS AND AREAS SHOWN ON THIS PLAN ARE SUBJECT TO FINAL COUNCIL SEALING APPROVAL AND REGISTRATION IN THE DEPARTMENT OF RESOURCES.
- EARTHWORKS FILL ON THE SUBJECT ALLOTMENT WILL BE UNDERTAKEN AND COMPACTED IN ACCORDANCE WITH THE PROVISIONS OF AS3798-2007 TABLES 5.1 AND 8.1 UNDER
- ALL CIVIL SERVICES SHOWN ARE FOR INFORMATION PURPOSES ONLY AND ARE NOT REQUIRED UNDER THE PROVISIONS OF THE LAND SALES ACT. THE LOCATION OF SERVICES IS SUBJECT TO CHANGE WITHOUT NOTICE. IT IS THE PURCHASER'S RESPONSIBILITY TO CONFIRM THE LOCATION OF THE SERVICES BY FIELD SURVEY.
- FUTURE LOTS ARE INDICATIVE ONLY AND ARE SUBJECT TO CHANGE AT THE DEVELOPER'S ABSOLUTE DISCRETION.



The dimensions and areas shown hereon are subject to field survey and also to the requirements of Council and any other authority which may have requirements under any relevant legislation.

Contour Interval 0.5 Metres.

See draft plan SP327444 for more information.

Refer to City of Ipswich Minor Alteration to Development Approval 2834/2019/MAPDA/B dated 3 August 2022 for full details.

Operation Works Approval TBD.

This note is an integral part of this plan.

DISCLOSURE PLAN

Description

PROPOSED LOT 302 CADENCE RIPLEY LAND AT BINNIES ROAD **RIPLEY**

1:400 at A4

LOT 905 ON SP327443 Scale in Metres

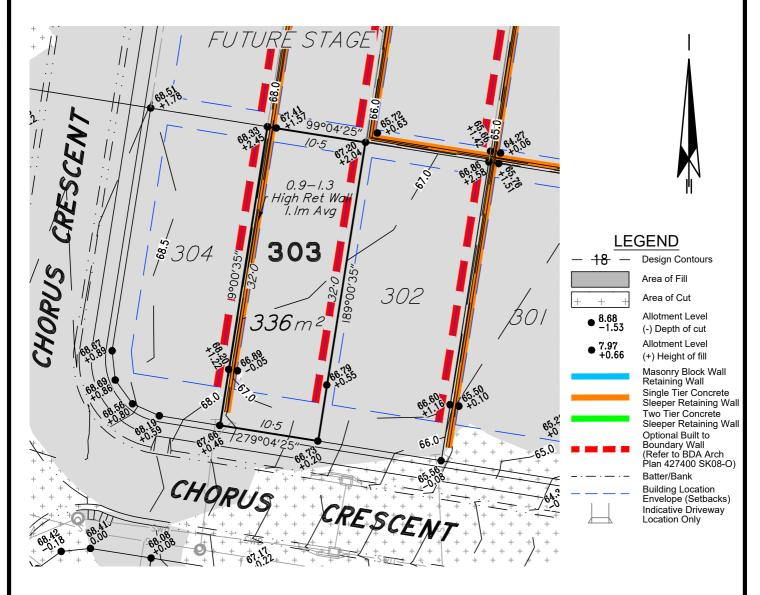
Norris Clarke & O'Brien Pty Ltd Licensed Surveyors Town Planners Development Consultants

Level 1 - Aldi Centre, 12 Bishop Street Level 1 - Aidl centre, 12 Bisnop Street Kelvin Grove QLD 4059 ph: 07 3012 0000 fax: 07 3012 0099 email: info@ncob.com.au ACN 056 870 770 ABN 15 056 870 770


Digital File 10935DP—4A.DWG

AVJennings[®]





- ALLOTMENTS MAY HAVE BEEN TRIMMED, RESHAPED AND TOPSOIL RESPREAD. ANY EARTHWORKS OR FILL ASSOCIATED WITH THOSE WORKS IS NOT SHOWN AND HAS NOT BEEN SUBJECT TO ENGINEERING COMPACTION REQUIREMENTS. IT IS ANTICIPATED THE DEPTH OF SUCH WORKS WOULD NOT EXCEED 450mm, HOWEVER, ISOLATED AREAS GREATER THAN THAT DEPTH MAY OCCUR.
- IT IS THE PURCHASER'S RESPONSIBILITY TO ARRANGE THEIR OWN INDEPENDENT GEOTECHNICAL TESTING ON A FILLED OR ANY ALLOTMENT TO DETERMINE FOUNDATION REQUIREMENTS PRIOR TO CONSTRUCTION.
- IT IS THE PURCHASER'S RESPONSIBILITY TO OBTAIN THE ACCURATE LOCATION OF SERVICES FROM THE LOCAL AUTHORITY.
- THE DIMENSIONS AND AREAS SHOWN ON THIS PLAN ARE SUBJECT TO FINAL COUNCIL SEALING APPROVAL AND REGISTRATION IN THE DEPARTMENT OF RESOURCES.
- EARTHWORKS FILL ON THE SUBJECT ALLOTMENT WILL BE UNDERTAKEN AND COMPACTED IN ACCORDANCE WITH THE PROVISIONS OF AS3798-2007 TABLES 5.1 AND 8.1 UNDER
- ALL CIVIL SERVICES SHOWN ARE FOR INFORMATION PURPOSES ONLY AND ARE NOT REQUIRED UNDER THE PROVISIONS OF THE LAND SALES ACT. THE LOCATION OF SERVICES IS SUBJECT TO CHANGE WITHOUT NOTICE. IT IS THE PURCHASER'S RESPONSIBILITY TO CONFIRM THE LOCATION OF THE SERVICES BY FIELD SURVEY.
- FUTURE LOTS ARE INDICATIVE ONLY AND ARE SUBJECT TO CHANGE AT THE DEVELOPER'S ABSOLUTE DISCRETION.



The dimensions and areas shown hereon are subject to field survey and also to the requirements of Council and any other authority which may have requirements under any relevant legislation.

Contour Interval 0.5 Metres.

See draft plan SP327444 for more information.

Refer to City of Ipswich Minor Alteration to Development Approval 2834/2019/MAPDA/B dated 3 August 2022 for full details.

Operation Works Approval TBD.

This note is an integral part of this plan.

DISCLOSURE PLAN

Description

PROPOSED LOT 303 'CADENCE RIPLEY' LAND AT BINNIES ROAD **RIPLEY** LOT 905 ON SP327443

Scale in Metres 1:400 at A4 Norris Clarke & O'Brien Pty Ltd

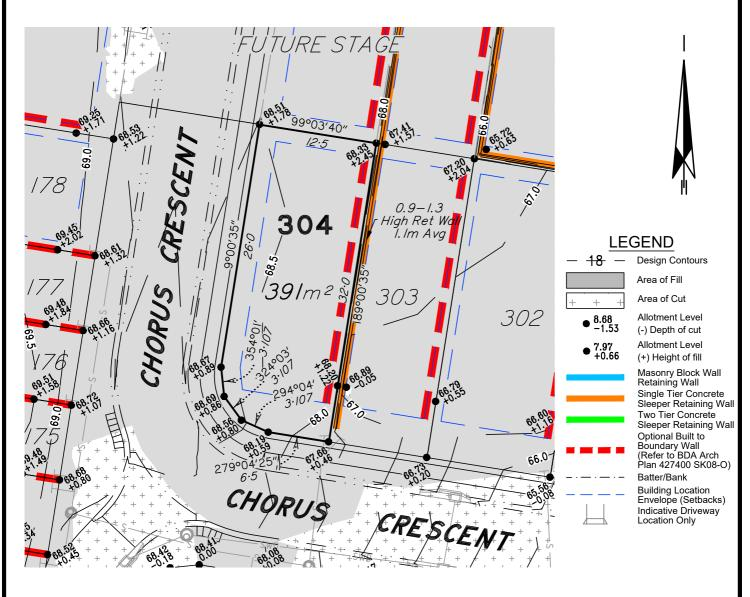
Licensed Surveyors Town Planners **Development Consultants**

Level 1 - Aldi Centre, 12 Bishop Street
Kelvin Grove QLD 4059
ph: 07 3012 0000 fax: 07 3012 0099
email: info@ncob.com.au
ACN 056 870 770 ABN 15 056 870 770


Digital File 10935DP—4A.DWG

AVJennings[®]





- ALLOTMENTS MAY HAVE BEEN TRIMMED, RESHAPED AND TOPSOIL RESPREAD. ANY EARTHWORKS OR FILL ASSOCIATED WITH THOSE WORKS IS NOT SHOWN AND HAS NOT BEEN SUBJECT TO ENGINEERING COMPACTION REQUIREMENTS. IT IS ANTICIPATED THE DEPTH OF SUCH WORKS WOULD NOT EXCEED 450mm, HOWEVER, ISOLATED AREAS GREATER THAN THAT DEPTH MAY OCCUR.
- IT IS THE PURCHASER'S RESPONSIBILITY TO ARRANGE THEIR OWN INDEPENDENT GEOTECHNICAL TESTING ON A FILLED OR ANY ALLOTMENT TO DETERMINE FOUNDATION REQUIREMENTS PRIOR TO CONSTRUCTION.
- IT IS THE PURCHASER'S RESPONSIBILITY TO OBTAIN THE ACCURATE LOCATION OF SERVICES FROM THE LOCAL AUTHORITY.
- THE DIMENSIONS AND AREAS SHOWN ON THIS PLAN ARE SUBJECT TO FINAL COUNCIL SEALING APPROVAL AND REGISTRATION IN THE DEPARTMENT OF RESOURCES.
- EARTHWORKS FILL ON THE SUBJECT ALLOTMENT WILL BE UNDERTAKEN AND COMPACTED IN ACCORDANCE WITH THE PROVISIONS OF AS3798-2007 TABLES 5.1 AND 8.1 UNDER
- ALL CIVIL SERVICES SHOWN ARE FOR INFORMATION PURPOSES ONLY AND ARE NOT REQUIRED UNDER THE PROVISIONS OF THE LAND SALES ACT. THE LOCATION OF SERVICES IS SUBJECT TO CHANGE WITHOUT NOTICE. IT IS THE PURCHASER'S RESPONSIBILITY TO CONFIRM THE LOCATION OF THE SERVICES BY FIELD SURVEY.
- FUTURE LOTS ARE INDICATIVE ONLY AND ARE SUBJECT TO CHANGE AT THE DEVELOPER'S ABSOLUTE DISCRETION.



The dimensions and areas shown hereon are subject to field survey and also to the requirements of Council and any other authority which may have requirements under any relevant legislation.

Contour Interval 0.5 Metres.

See draft plan SP327444 for more information.

Refer to City of Ipswich Minor Alteration to Development Approval 2834/2019/MAPDA/B dated 3 August 2022 for full details.

Operation Works Approval TBD.

This note is an integral part of this plan.

DISCLOSURE PLAN

Description

PROPOSED LOT 304 'CADENCE RIPLEY' LAND AT BINNIES ROAD **RIPLEY** LOT 905 ON SP327443

Scale in Metres 1:400 at A4

Norris Clarke & O'Brien Pty Ltd Licensed Surveyors Town Planners Development Consultants

Level 1 - Aldi Centre, 12 Bishop Street Level 1 - Aud Centre, 12 Bisnop Street Kelvin Grove QLD 4059 ph: 07 3012 0000 fax: 07 3012 0099 email: info@ncob.com.au ACN 056 870 770 ABN 15 056 870 770

Digital File 10935DP—4A.DWG